

Mt Piper Ash Placement Project Lamberts North
Annual Environment Management Report
September 2015 – August 2016

Lamberts North Annual Environment Management Report

Name of Operation	Mt Piper Ash Placement Lamberts North
Name of Operator	EnergyAustralia NSW
Development Consent / Project Approval #	09_0186
Environment Protection Licence (EPL) #	13007
Water Access Licence (WAL) #	10AL116411
Water Supply and Water Use Approval #	10CA117220
AEMR start date	1 st September 2015
AEMR end date	31 st August 2016

I, Amanda Jones, certify that this report is a true and accurate record of the compliance status of Mt Piper Ash Placement – Lamberts North for the period 1st September 2015 to 31st August 2016 and that I am authorised to make this statement on behalf of EnergyAustralia NSW.

Note:

- a) The Annual Review is an 'environmental audit for the purposes of section 122B(2) of the Environmental Planning and Assessment Act 1979. Section 122E provides that a person must not include false or misleading information (or provide information for inclusion in) an audit report produced to the Minister in connection with an environmental audit if the person knows that the information is false or misleading in a material respect. The maximum penalty is, in the case of a corporation, \$1 million and for an individual, \$250,000.
- b) The Crimes Act 1900 contains other offences relating to false and misleading information: section 192G (Intention to defraud by false or misleading statement maximum penalty 5 years imprisonment); sections 307A, 307B and 307C (False or misleading applications/information/documents maximum penalty 2 years imprisonment or \$22,000, or both).

Name of authorised reporting officer	Amanda Jones
Title of authorised reporting officer	Environment Leader
Signature of authorised reporting officer	Serio
Date	11/01/2017

This report may be cited as:

EnergyAustralia NSW (2017) Lamberts North Annual Environmental Management Report September 2015 – August 2016. EnergyAustralia NSW, NSW Australia.

Table of Contents

<u>Sec</u>	tion		<u>Page</u>
1.	Sun	nmary of compliance	1
2.	Intr	roduction	2
	2.1	Background	2
	2.2	Purpose of the AEMR	5
	2.3	Project contacts	5
3.	Con	nsents, Leases and Licences	6
	3.1	Operations Environmental Management Plan	6
	3.2	Construction Environmental Management Plan	6
4.	Оре	erations during reporting period	7
	4.1	Normal operating hours	7
	4.2	Abnormal or emergency operating conditions	7
	4.3	Next reporting period	8
5.	Acti	ions required from previous AEMR review	8
6.	Env	rironmental management and performance	10
	6.1	Ash delivery and placement	12
		6.1.1Environmental Management	12
		6.1.2Environmental Performance	12
		6.1.3Reportable Incidents	13
		6.1.4Further Improvements	13
	6.2	Operational Noise Monitoring	13
		6.2.1Environmental Management	13
		6.2.2Environmental Performance	14
		6.2.3Reportable Incidents	
		6.2.4Further Improvements	16
	6.3	Soil Quality Monitoring	
	6.4	Ecological Monitoring	
		6.4.1Environmental Management	
		6.4.2Environmental Performance	
		6.4.3Reportable Incidents	
		6.4.4Further Improvements	
	6.5	Air Quality Monitoring	
		6.5.1Environmental Management	
		6.5.2Environmental Performance	
		6.5.3Reportable Incidents	
		6.5.4Further Improvements	
	6.6		
		6.6.1Environmental Management	
		6.6.2Environmental Performance	
		6.6.3Reportable Incidents	
	c 7	6.6.4 Further Improvements	
	6.7	Heritage Management	26

		6.7.1Environmental Management	26
		6.7.2Environmental Performance	27
		6.7.3 Reportable Incidents	27
		6.7.4Further Improvements	27
7.	Wat	ter management	. 28
	7.1	Groundwater Monitoring	28
		7.1.1Environmental Management	28
		7.1.2Environmental Performance	28
		7.1.3Reportable Incidents	29
		7.1.4Further Improvements	29
	7.2	Surface Water Quality Monitoring	30
		7.2.1Environmental Management	30
		7.2.2Environmental Performance	30
		7.2.3Reportable Incidents	31
		7.2.4Further Improvements	31
	7.3	Hydrological Monitoring	31
	7.4	Erosion and Sediment Control	31
		7.4.1Environmental Management	31
		7.4.2 Environmental Performance	
		7.4.1Reportable Incidents	34
		7.4.2Further Improvements	34
8.	Lan	dscape and Revegetation	. 35
		8.1.1Environmental Management	35
		8.1.2Environmental Performance	36
		8.1.3Reportable Incidents	36
		8.1.4Further Improvements	36
9.	Con	nmunity	. 37
	9.1	Community complaints	37
10.	Insp	pections and Audits	. 38
		10.1.1 Environmental Management	38
		10.1.2 Environmental Performance	39
11.	Inci	dents and non-compliances during the reporting period	. 53
12.	Acti	ivities Proposed in the reporting period	. 53
	12.1	Environmental Management Targets and Strategies for the Next Year	53
13.		erences	
1/1	Glo	ssary of Torms	E6

List	of	P	la	tes
------	----	---	----	-----

Plate 1 View south along the excavated Lamberts North drainage line circa 2014. Courtesy: Lend Lease	33
Plate 2 View north over LN Pond. Courtesy: Lend Lease	33

List of Tables

<u>Table</u>	<u>Page</u>
Table 1 Summary of compliance assessment findings for the management period	1
Table 2 Lamberts North Ash Placement Contact	5
Table 3 Key Consents, Leases, Licenses and Permits	6
Table 4 Operations Summary	7
Table 5 Actions required from last AEMR	8
Table 6 Representative noise measurement locations	13
Table 7 Operational Noise Criterion (L _{Aeq(15 minutes)} dB(A))	14
Table 8 Summary of maximum predicted noise level against the noise criteria (dBA) – September 2015	15
Table 9 Summary of predicted noise level against the noise criteria (dBA) - March 2016	16
Table 10 Guide for sprinkler hours	19
Table 11 Waste record of Wastes and recycling placed within Lamberts North Ash Placement area	26
Table 12 Environmental inspection program	38
Table 13 Findings from Independent Environmental Compliance Audit (Aurecon, 2014a)	40
Table 14 Summary of findings from monthly desktop audit for May 2016 (Lend Lease, 2016)	44
Table 15 Findings from the October 2015 Lamberts North Internal Audit (EANSW, 2015c)	47
Table 16 Findings from August 2016 Lamberts North Internal Audit (EANSW, 2016b)	49
Table 17 Status update of Findings from August 2015 Lamberts North Internal Audit (EANSW, 2015b)	51

List of Figures

<u>Figure</u>	<u>Page</u>
Figure 1 Regional context map	3
Figure 2 Site location and land tenure	4
Figure 3 Environmental monitoring locations	11
Figure 4 Efficacy of irrigation operations September 2015 - August 2016	20
Figure 5 Combined averages for the 5 OEMP dust depositional gauges	21
Figure 6 Depositional Dust Summary for Dust Gauge 19	21
Figure 7 Depositional Dust Summary for Dust Gauge 20	22
Figure 8 Depositional Dust Summary for Dust Gauge 21	22
Figure 9 Depositional Dust Summary for Dust Gauge 22	22
Figure 10 Depositional Dust Summary for Dust Gauge 23	23
Figure 11 Average PM ₁₀ data from the Mt Piper TEOM from September 2015 to August 2016	23
Figure 12 Average PM ₁₀ data from the Blackmans Flat AQMS for September 2015 to August 2016	24
Figure 13 PM _{2.5} data from Blackmans Flat AQMS for September 2015 to August 2016	24

List of Appendices

<u>Appendix</u>	<u>Page</u>
Appendix A	57
Detailed review checklist for Conditions of Approval	57
Appendix B	99
OEMP – Table 4-1: Licences, permits and approvals required for the Project	99
Appendix C	100
Environmental Monitoring Program	100
Appendix D	101
Lamberts North Operational Noise Assessment – September 2015	101
Appendix E	102
Lamberts North Operational Noise Assessment – March 2016	102
Appendix F	103
Lamberts North Ash Repository Water Quality Report 2015 – 2016	103
Appendix G	104
Mt Piper Ash Repository Lamberts North Air Quality Report 2015 – 2016	104
Appendix H	105
Lamberts North Internal Audit October 2015	105
Appendix I	106
Lamberts North Internal Audit August 2016	106
Appendix J	107
Nalco Laboratory QA and QC 2015-2016	107

1. Summary of compliance

On 16 February 2012, the NSW Department of Planning and Infrastructure (DP&I) approved the Mount Piper Ash Repository Project for the construction and operation of a new ash placement area at Lamberts Gully. In September 2013, ash placement began at Lamberts North with fresh fly ash placement commencing from the north-western corner, placed directly onto the soil base which was constructed at RL 917 m.

The Lamberts North Annual Environment Management Report (AEMR) has been prepared pursuant to Condition E21 of the Minister's Conditions of Approval for the Project (DPI, 2012), which states that EnergyAustralia NSW must prepare and submit an Annual Environmental Management Report. Accordingly, the Annual Environment Management Report (AEMR) has been developed to satisfy the relevant Conditions of Approval for the project. Information in the AEMR is provided for the twelve month period from September 2015 to August 2016. The AEMR includes, but is not necessarily limited to:

- Review of project performance against the Operation Environmental Management Plan (OEMP) and the Conditions of Approval (CoA);
- Details of compliance with CoAs;
- Reference to the Complaints Register for the twelve-month period and details of how these complaints were addressed and resolved;
- Identification of any circumstances in which the environmental impacts and performance of the project during the 12 month period have not been generally consistent with the environmental impacts and performance predicted in the documents listed under CoA A1, with details of additional mitigation measures applied to the project to address recurrence of these circumstances;
- Results of all environmental monitoring required under CoA, including interpretations and discussion by a suitably qualified person; and
- A list of all occasions in the preceding twelve-month period when environmental goals/objectives/impact assessment criteria for the project have not been achieved, indicating the reason for failure to meet the criteria and the action taken to prevent recurrence of that type of failure.

The AEMR has also been prepared in accordance with the NSW Government's *Post-approval requirements for State significant mining developments Annual Review Guideline*.

The Lamberts North ash repository achieved a compliant standard of environmental performance during the reporting period (September 2015 to August 2016) as provided in Table 1. A detailed review of compliance with the Conditions of Approval (CoA) is presented in Appendix A.

Table 1 Summary of compliance assessment findings for the management period

Were all conditions of the relevant approval(s) complied with				
Project Approval #09_0186 YES/NO				
Environment Protection License (EPL) #13007 YES/NO				
Water Access License (WAL) #10AL116411 YES/NO				

In assessing compliance with CoAs, the following compliance categories were used in accordance with the NSW Government's *Independent Audit Guideline*:

- Compliance;
- Non-compliance;

- Administrative non-compliance; and
- Note.

No incidents or non-compliances were recorded during the reporting period.

2. Introduction

2.1 Background

The Mt Piper Power Station comprises of two 700 MW coal-fired steam turbine generators, built over two stages in 1992 and 1993. The power station is located approximately 17 km northwest of Lithgow and five kilometres east of Portland (Figure 1). In 1990 Lithgow City Council granted Delta Electricity (now EnergyAustralia NSW) consent for ash placement in the former Western Main open cut mine void adjacent to the power station. The ash placement area is in close proximity to the Mt Piper Power Station and is identified as Area 1 (Figure 2) in the Mt Piper Power Station Ash Placement Project Environment Assessment (SKM, 2010). EnergyAustralia acquired Mount Piper Power Station and associated land holdings and infrastructure from the state owned Delta Electricity in September 2013.

Ash from the power station is placed in a dry ash repository, and approximately 680,000 m3 of ash has been placed in this area on an annual basis. Based on the rate of ash emplacement, it was anticipated that this area would reach capacity by 2015. A proposal to create a new ash placement area in the Lamberts Gully area was submitted to the Department of Planning and Infrastructure (now Department of Planning and Environment) in 2009 and was approved in February 2012. The approved emplacement area includes former coal workings, and was also used for coal washery operations by the previous landholder.

Subsequent to Project Approval, Delta Electricity proposed to increase the area of ash placement within the Northern section of the Lamberts Gully site and to change the direction and location of the drainage line proposed to take clean water from the south west boundary (SKM, 2012). At this point the Project was essentially divided into two parts - Lamberts North and Lamberts South; this was in response to the uncertainty of Lamberts South becoming available in the future for ash placement due to land ownership issues outside Delta Electricity's control.

The Project Approval contains a number of conditions that need to be complied with by EnergyAustralia NSW, as the proponent, at different stages of the Project (Section 3). Condition E21 of the Project Approval (DPI, 2012) requires that EnergyAustralia NSW prepare and submit an Annual Environmental Management Report (AEMR) for the approval of the Director-General, Department of Planning and Infrastructure (DP&I).

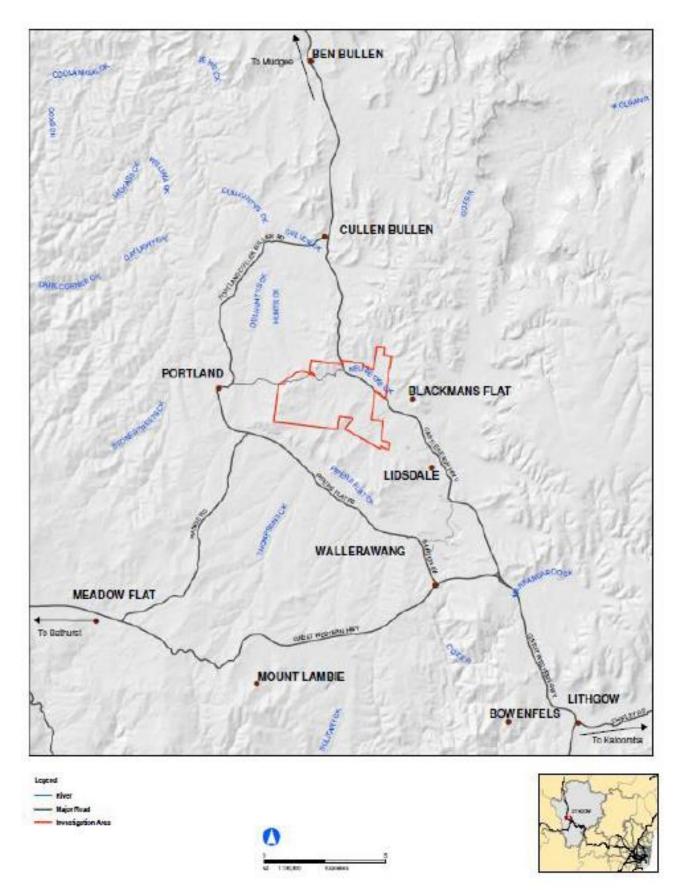


Figure 1 Regional context map

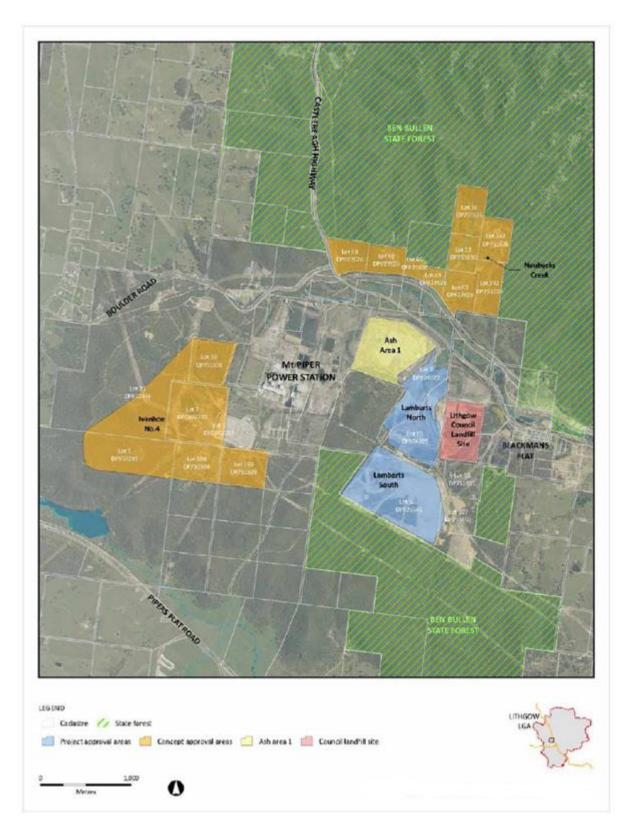


Figure 2 Site location and land tenure

2.2 Purpose of the AEMR

This Annual Environmental Management Report has been prepared in order to satisfy Condition E21 of the Project Approval (DPI, 2012). The AEMR is to include, but not necessarily be limited to:

- Review of project performance against the Operation Environmental Management Plan (OEMP) (Conditions of Approval (CoA) D2) and the Conditions of this Approval;
- Details of compliance with CoAs;
- A copy of the Complaints Register (refer to CoA B11) for the preceding twelve-month period (exclusive of personal details), and details of how these complaints were addressed and resolved;
- Identification of any circumstances in which the environmental impacts and performance of the project
 during the 12 month period have not been generally consistent with the environmental impacts and
 performance predicted in the documents listed under CoA A1, with details of additional mitigation
 measures applied to the project to address recurrence of these circumstances;
- Results of all environmental monitoring required under CoA, including interpretations and discussion by a suitably qualified person; and
- A list of all occasions in the preceding twelve-month period when environmental goals/objectives/impact
 assessment criteria for the project have not been achieved, indicating the reason for failure to meet the
 criteria and the action taken to prevent recurrence of that type of failure.

The report has been prepared in accordance with the NSW Government's *Post-approval requirements for State significant mining developments Annual Review Guideline.*

2.3 Project contacts

The contact details for Lamberts North Ash Placement are listed in Table 2.

Table 2 Lamberts North Ash Placement Contact

Contact Person	Position	Telephone
Dr Coleen Milroy	Lamberts North Environment Representative	(02) 6354 8362

3. Consents, Leases and Licences

This AEMR has been prepared to address the relevant conditions of the project approval and the Statement of Commitments which have been triggered during the reporting period. The operation of the Lamberts North project must comply with the following statutory requirements (Table 3):

Table 3 Key Consents, Leases, Licenses and Permits

Approval/Lease/Licence	Issue Date	Expiry Date	Details/Comments
Project Approval 09_0186	16 February	-	Detailed summary provided in Appendix A
Environment Protection License (EPL) No. 13007	29 June 2015	01 Jan 2020 (Review Date)	Detailed summary provided in Appendix A
Mt Piper Ash Repository Area – Submissions Report	March 2011	-	-
Mt Piper Power Station Ash Placement Project – Environmental Assessment, Consistency Report	August 2010 May 2012	-	-
Other licenses, permits and approvals	-	-	Detailed summary within Section 4.1.2 of the OEMP
Other relevant legislation, guidelines and approvals	-	-	Detailed summary within Section 4.1.3 of the OEMP (Appendix #)

A summary of compliance against the applicable statutory requirements is provided Section 0.

3.1 Operations Environmental Management Plan

The Operations Environmental Management Plant (OEMP) provides the framework to manage the environmental aspects associated with the operation of Lamberts North. The OEMP (CDM Smith, 2013) outlines the requirements associated with the project as stipulated in the relevant provisions of the Project Approval 09_0186 issued by the DP&I, the EPL 13007 issued by the NSW Department of Environment and Climate Change (DECC), and the Statement of Commitments (SoC) presented in the Submissions Report (SKM, 2011).

The scope of the OEMP covers all operations involving the movement and placement of ash from Mt Piper Power Station (MTPPS) to Lamberts North Ash Repository. Performance against the OEMP is provided generally in Sections 6 - 10.

3.2 Construction Environmental Management Plan

A Construction Environmental Management Plan (CEMP) for Lamberts North was developed in consultation with EnergyAustralia NSW's Western Environment Section and approved by the then DP&I in November 2012. The CEMP meets the requirements of CoA B4, providing the framework to manage the environmental aspects associated with construction works during Lamberts North operations. The CEMP has been written to address the requirements associated with the project as stipulated in the relevant provisions of the Project Approval 09_0186 issued by the DP&I (CDM Smith, 2012a).

4. Operations during reporting period

All ash placement operations for Mt Piper Power Station, including Lamberts North Ash Repository, are undertaken by a contracted specialist in ash placement. Lend Lease is the current service provider for EnergyAustralia NSW in all aspects of ash and dust management. The Lamberts North ash repository is currently managed under and 'operate and maintain' contract.

A summary of operations at Lamberts North within the reporting period can be found in Table 4.

Table 4 Operations Summary

Activity	Previous reporting period	This reporting period	Next reporting period*	
Ash delivered to site (T)	125,971	133,342	130,000	
Total ash produced at Mt Piper (T)	590,858	745,835	670,000	
Ash reused for cement production (T)	303,174	270,726	290,000	
Total reclaimed furnace bottom ash and fly ash (T)	0	2038	1020	
Total Ash Footprint (ha)	6.2 ha	8.1 ha	8.1 ha	
Area of repository capped (ha)	Nil	Nil	<1 (not at height yet)	

^{*}Figures are based on average of previous years.

4.1 Normal operating hours

The normal hours of operation for the Project are between 6 am and 8 pm Monday to Friday, and 6 am to 5 pm Saturday and Sunday in accordance with Condition E1. Operations outside these hours are defined as abnormal or emergency operating conditions and are subject to specific requirements in accordance with E2 (Section 2.2.2 OEMP).

4.2 Abnormal or emergency operating conditions

Conditions under which operations outside the normal hours of operation can occur have been specified in the Project Approval and can be described as follows:

- Where it is required to avoid the loss of lives, property and/or to prevent environmental harm; or
- Where a breakdown of plant and/or equipment at the repository or the Mt Piper Power Station and the proposed Mt Piper Power station Extension project with the effect of limiting or preventing ash storage at the power station outside the normal operating hours Condition E1 (Section 3.1 OEMP).

- Where a breakdown of an ash haulage truck(s) or the conveyor belts prevents haulage during the
 operating hours stipulated under Condition E1 combined with insufficient storage capacity at Mt Piper
 Power Station to store ash outside of the normal operating hours; or
- In the event that the National Electricity Market Management Company (NEMMCO), or a person authorised by NEMMCO, directs EnergyAustralia NSW (as a licensee) under the National Electricity Rules to maintain, increase or be available to increase power generation for system security and there is insufficient ash storage capacity at the Mt Piper Power Station to allow for the ash to be stored.

Under these circumstances, EnergyAustralia NSW is required to notify the EPA, formerly DECC, and nearby sensitive receivers prior to any emergency ash haulage or placement operations outside of the 'normal operation' hours, and the Director-General of the DP&I within 7 days after the emergency operations have occurred.

No operating conditions have occurred at the Lamberts North ash repository outside the normal operating hours during the reporting period.

4.3 Next reporting period

For the next reporting period, the following is expected to occur:

- September 2016 to February 2017. Close out fresh ash placement to Lamberts North and then place brine
 ash to MPA1 Brine Area. Placement of Furnace Bottom ash to MPA 1 stockpile Furnace bottom ash to
 haul road maintenance. Ash placement with compaction and with water management directed to
 containment ponds.
- February 2017 to August 2017. Close out brine ash placement with fresh ash capping to brine batters.
 Proceed and continue with fly ash placement into Lamberts North. Approximate fly ash placement 40,000 t/month for six months. Placement of Furnace Bottom ash to MPA 1 stockpile and furnace bottom ash to haul road maintenance.
- Ash placement with compaction and with water management directed to containment ponds.
- Water cart usage, sprinkler operations and sprinkler rotation for dust suppression on exposed ash areas.
- Environmental monitoring, dust, weather, surface water, groundwater levels.
- Maintenance of pumps to manage detention basins and irrigation supplies.
- Management of the 14ML LN Pond2 water levels to ensure irrigation supply and rainfall runoff containment.
- Maintenance of permanent subsurface drainage system along the stability wall.

5. Actions required from previous AEMR review

The 2014-15 Lamberts North AEMR was submitted to the DP&E along with a cover letter dated 10 March 2016. No response has been received from the Department to date to indicate if the Department is generally satisfied that the 2014-15 adequately addresses the relevant requirements of the approval. Therefore the actions detailed within Table 5 are based on the further improvements recommended within the 2014-15 AEMR.

Table 5 Actions required from last AEMR

Actions Required	Response	
The compaction rate of an average of 95% needs to be reviewed in the	Table 6-11 within the OEMP has been updated to reflect that	
OEMP because it should be a target, not an absolute figure.	the compaction rate of 95% is a target and not an absolute.	

Actions Required	Response	
Collect 12 months of groundwater data at the two Lamberts North bores once they have been installed at the northern embankment wall	Only one bore was installed within the northern embankment wall. Embankment bore D20 was installed in December 2015 and has been sampled on a monthly basis. Data from September to December 2016 will be included in the 2016-17 Lamberts North AEMR.	
Continue to measure groundwater height and water quality to assess the effects, if any, of the ash placement area on the groundwater quality at the receiving water sites.	Groundwater height and water quality has continued to be measured during the 2015-16 reporting year. A summary of the assessment of the effects, if any, of the ash placement area on the groundwater quality at the receiving water sites is provided in Section 7.1 of this report.	
Assess the data for effects, if any, of rainfall infiltration through the ash placement, dust suppression sprinkler water infiltration and rainfall runoff seepage through the bottom of a temporary unlined pond in the ash area	A summary of the assessment of the effects, if any, of rainfall infiltration through the ash placement, dust suppression sprinkler water infiltration and rainfall runoff seepage is provided in Sections 7.1 and 7.2 of this report. A summary of the assessment of the effects, if any, of the ash placement area on the groundwater quality at the receiving water sites is provided in Section 7.1 of this report.	
Determine the effects, if any, of the total infiltration on groundwater quality at the receiving water sites		
Investigate the necessity for the UTS Mt Piper Groundwater model to be re-formulated and re-run, if required, to include the Lamberts North Area.	The OEMP suggested that, if there is any significant increase in the groundwater level at bore D1, flow calculations should be undertaken and consideration giving to re-running the groundwater model. The 2014-15 and 2015-16 water quality assessment reports (Aurecon, 2015b; Aurecon, 2016b) found there has been no significant rise in the groundwater level at bore D1 and the groundwater levels in the bore installed in the Lamberts North embankment indicated that the groundwater was about 7m lower than the base of the ash. Therefore the need to re-formulate and re-run the UTS Mt Piper Groundwater model is not required.	
Update the OEMP to include the new groundwater bores	OEMP update to include new groundwater bores yet to be performed.	
Continue to assess the effects, if any, of the total infiltration on surface water quality at the receiving water sites.	Surface water water quality has continued to be measured during the 2015-16 reporting year. A summary of the assessment of the effects, if any, of the ash placement area on the groundwater quality at the receiving water sites is provided in Section 7.2 of this report.	
Update the OEMP to have nitrate concentrations in Neubecks Creek monitored with detection limits that are lower than the ANZECC (2000) guidelines for protection of aquatic life.	Nitrate concentrations in Neubecks Creek are being monitored with detections limits lower than the ANZECC (2000) guidelines for protection of aquatic life. The OEMP has been updated accordingly.	

6. Environmental management and performance

Environmental monitoring for the operations at Lamberts North Ash Placement Area is designed to comply with the regulatory requirements specified in Section 3 of this AEMR, and also to provide an ongoing analysis of the condition of the environment surrounding the operations. Environmental monitoring is performed as part of the monitoring program at the sites indicated within Figure 3 and the results are used as indicators of the effectiveness of the environmental controls, and as guidelines for the management and maintenance of key environmental procedures.

Detailed procedures outlining the environmental monitoring responsibilities of key stakeholders and the impacts to be mitigated can be found within the individual sub-plans of the OEMP. Details regarding the environmental responsibilities, key stakeholders and the impacts to be mitigated regarding construction activities can be found within the CEMP. A summary of the environmental management measures and associated performance are provided in the sections below (6.1-7.2).

Performance against environmental monitoring and compliance requirements are provided by Lend Lease as a monthly Client Service Report and through external consultant and internal data and reports. Summaries of these reports are provided in the sections below (6.1-7.2) and in Appendices D - I.

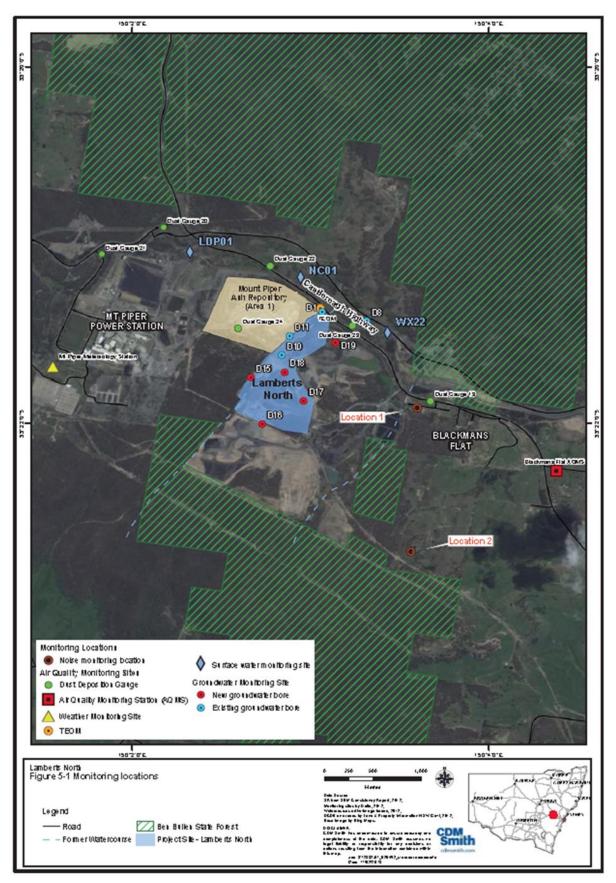


Figure 3 Environmental monitoring locations

6.1 Ash delivery and placement

6.1.1 Environmental Management

Ash generated as a by-product from the operation of Mt Piper Power Station is transported by conveyer from the Station to RL 937 m at the Mount Piper Ash Repository as part of the existing operations. Ash is then transported by heavy haulage vehicles (generally one to two trucks) from RL 937 m to either the previously established Mt Piper Ash Repository (Area 1), or to Lamberts North. Transport to Lamberts North is facilitated via the southern boundary haulage road in the existing ash repository. On delivery to the Lamberts North ash repository area, the water conditioned ash is deposited at the working face where compactors and bulldozers are then used to place the ash in stable landforms and to establish adequate and appropriate drainage. Ash placement can be broadly described as including the following processes:

- Identifying the current operational location for placement of ash.
- Placing ash at the existing face using truck and shaping of ash with a bulldozer.
- The ash is treated to achieve and average compaction of 95%, relative to its maximum standard compaction, through controlled combination of water addition and machine compacting with the use of rollers and rubber-tyred vehicles.
- Ash is placed in layers and stepped to produce an overall batter slope of approximately 1(V):4(H), with benches added every 10 m in vertical height change. This process of ash placement produces an average batter length of 40 m.
- The sequence of ash placement will entail initially placing ash across the site starting from the most northerly part, then towards the east and south of Lamberts North, working to reach a final design height of 960 m AHD through abutment with Mount Piper Area 1 ash placement.
- Boundary faces are sequentially covered with material to be sourced from locally available material and commence replanting and restoration activities. The process is repeated until Lamberts North is filled to its maximum permissible height and extent.
- Ash will be placed to the desired height (0.5 m to 1 m lifts) in pads, with materials that have been
 moisture-conditioned with water placed in the lower layers to an elevation as specified in approved
 design drawings, with corresponding heights of 10 m.
- Methods for the placement of ash materials to optimise compaction and stability of the emplacement areas include target moisture contact, compaction density, and progressive capping and vegetation.

Capping of exposed ash areas will be undertaken progressively as Lamberts North reaches the design height of 940 metres AHD. Progressive revegetation will occur on the batters and laybacks as required as ash placement commences. Lend Lease has commenced rehabilitation on the north east embankment with the current rehabilitation practices effective with no evidence of major erosion issues on the embankments and laybacks (Aurecon, 2014). On completion of ash placement in Lamberts North, the site will be revegetated as outlined in the revegetation plan (section 6.8).

6.1.2 Environmental Performance

A total of 133,342 tonnes of ash has been placed in Lamberts North during the 2015-2016 reporting period.

Operations at Lamberts North are considered to have met the following targets of the Ash Management targets and Performance indicators of the OEMP (OEMP Section 6.1):

- Compliance with the normal hours of operation condition for at least 98% of the year and its stretch target of 100% of the year-
 - Operation records show the Stretch Target has been achieved, i.e. 100% within normal hours;
- Compliance with the ash placement and compaction procedures target of 95% dry density ratio exceeded at monthly testing from September 2015 to August 2016 averaging 97.0%.
 - Compaction testing is done on a monthly basis at the ash placement site. The Lend Lease monthly reviews submitted to EnergyAustralia NSW contain the compaction test results for each month. Average compaction of at least 95% was not achieved for all the months within the reporting period, with results of 91.7% and 90.3 % recorded in May and June 2016, respectively.
- Integrate within the concept of ash management a market development program of alternative uses for coal combustion products other than repository storage.
 - As detailed within EnergyAustralia Ash Management Strategy Update (EANSW, 2016a), EnergyAustralia continues to supply fly ash as a supplementary cementitious material and have been approached by NuRock to establish an agreement in which NuRock could test to see if ash produced at Mt Piper Power Station could be used in the production of their products, which include blocks, pavers and aggregate for use in the construction industry.

All management and mitigation measures specified in the approved OEMP were found to be complied with.

6.1.3 Reportable Incidents

No reportable incidents have been recorded against ash delivery and placement for the reporting period.

6.1.4 Further Improvements

No further improvements have been identified for the next reporting period.

6.2 Operational Noise Monitoring

6.2.1 Environmental Management

The Lamberts North Operational Noise Management Plan (ONMMP) has been developed to address the specific requirements of the Conditions of Approval (CoA) D3 (a) and E7 to E14 for the Project. The ONMMP provides the framework to manage operational noise emissions and minimise potential noise impacts to sensitive receivers during the operation of the Project. The level of noise generated during the proposed works program will depend on the location of the receiver, the type and duration of works and intervening topography, and existing building structures between the noise emission source and receiver.

The residential community of Blackmans Flat is located to the east of the private haul road and ash repository site. The following residential properties, located within 1100m meters from Lamberts North, have been identified as the nearest potentially affected sensitive receivers to noise from the repository site:

Table 6 Representative noise measurement locations

Sensitive Receiver	Distance to Haulage Road (m)	
1. Blackmans Flat (east of Lamberts North)	1100	
2. Blackmans Flat (west of Castlereagh Highway)	1100	

During the reporting period compliance monitoring was conducted during the early morning and evening periods as per the requirements outlined in the ONMMP. The applicable operational noise criteria are outlined in the Project Approval (No. 09 0186), the OEMP and ONMMP. The criteria are summarised as follows:

The cumulative operational noise from the ash placement area and ash haulage activity shall not exceed a Laeq (15 minute) dba as defined in condition E7 and identified in Table 7.

Table 7 Operational Noise Criterion (L_{Aeq(15 minutes)} dB(A))

Location	Day (7 am – 6 pm)	Evening (6 pm – 10pm)	Night (10 pm – 7 am)
All private sensitive receivers within the township of Blackmans Flat	42	38	35
Blackmans Flat (west of Castlereagh Highway)	42	38	35

This criterion (Table 7) applies under all meteorological conditions except for any of the following:

- a) Wind speeds greater than 3 m/s at 10 meters above ground;
- b) Stability category F temperature inversion conditions and wind speed greater than 2m/second at 10m above ground level; and
- c) Stability category G temperature inversion conditions.

6.2.2 Environmental Performance

The Lamberts North Operational Noise Assessment 2013 (Aurecon, 2013) was performed within 60 days of the commencement of the operation of the Project in consultation with the EPA and submitted to the Director-General in accordance with CoA E11. The Noise assessment indicated that the relevant requirements of CoA E11 of the Minister's approval had been met. The recommendations, as outlined in Section 6 of the Operational Noise Assessment (Aurecon, 2013), to minimise noise emissions and ensure ongoing noise compliance were endorsed by the EPA and were addressed in the Operation Environmental Management Plan (CDM Smith, 2013).

Aurecon was engaged by EnergyAustralia NSW to carry out ongoing noise monitoring for the Lamberts North Ash Placement Area, located immediately to the east of the existing Mt Piper Ash Repository (Lend Lease, 2015a). The noise measurements were performed on two occasions – in September 2015 and March 2016. Noise monitoring for Lamberts North was performed as per the OEMP insofar that it was conducted at the two most affected sensitive receiver locations to measure the increase in noise to ensure that it satisfies the requirements defined in Condition E7 and the ONMMP. Routine noise monitoring conducted for the ash placement operations at Lamberts North was used as a benchmark for noise during normal operations versus noise generated from other activities; and evening periods were taken into account, as per the requirements outlined in the Lamberts North ONMMP. Detailed results of continuous noise measurements are shown in Appendix D and E.

The September noise monitoring report (Aurecon, 2015a) found that:

- From site observations at residential Location 1 (i.e. Blackmans flat), the ambient noise was dominated by the traffic along Castlereagh Highway, local domestic noises (for example dogs barking, etc.) and low frequency hum from Mt Piper Power Station. There was no audible noise from the westerly direction (i.e., Centennial coal, Springvale Mine, etc.) during our site attendance.
- The background noise level at the rural residential Location 2 (i.e. Wallerawang) was relatively similar to the background noise level at Location 1, especially during the evening and night time

Report Title: Mt Piper Ash Placement Project Lamberts North Annual Environmental Management Report 2015-2016

Objective ID: A895107

measurements. Noise contribution during the day and evening time period included noise from insects and birds. Other sources of ambient sound at this site included: natural sounds (from wind noise, etc.) and distant vehicle traffic noise.

- Based on sound localisation using binaural hearing during the attended measurements, there was no evidence of noise originating from the north westerly direction, thus indicating that noise contribution from Lamberts North to the overall equivalent sound pressure level at this location was negligible. Given the buffer distance of at least 2.5 km between Location 2 and Lamberts North, and with the intervening topography, the operational noise impact during day time at this location are considered to be minimal or insignificant.
- From site observations at the south eastern site boundary of Lamberts North, noise was clearly audible from the mobile plant operating on Mt Piper/ Lamberts North. The noise varies and included sources such as engine noise from the dump trucks, reverse beeps from dozer/ trucks, bucket bangs of dozer, loading of ash in the dump truck, etc.

The maximum predicted noise contribution resulting from the operation from four equipment plant at Lamberts North site at Location 1 and 2 were determined to be 38 dB(A) and 33 dB(A), respectively.

As evidenced in Table 8, noise associated with operation activities at Lamberts North complied with the day, evening and night time noise criteria at both the representative locations for the September noise monitoring.

Table 8 Summary of maximum predicted noise level against the noise criteria (dBA) – September 2015

Location	Predicted Noise	Day (7 am – 6 pm)	Evening (6 pm – 10 pm) ^	Night (10 pm – 7 am) ^
1. Blackman's Flat	38	✓	✓	N/A
2. Wallerawang	33	✓	✓	N/A

[^] No operational activity during evening and night time periods

The results from the March 2016 noise monitoring report (Aurecon, 2016a) were similar to those of the September 2015 monitoring and are summarised below:

- From site observations at residential Location 1 (i.e. Blackmans flat), the ambient noise was dominated by the traffic along Castlereagh Highway, local domestic noises (e.g. insects, etc.) and low frequency hum from Mt Piper Power Station. There was no audible noise from the westerly direction (i.e. Centennial coal, Springvale Mine, etc.) during our site attendance.
- Instantaneous (attended) noise level was measured in the range of Instantaneous noise level LAF 59-52 dBA when a vehicle was passing on Castlereagh Highway. Birds and insects contributed to the LAmax 15 minute of 81-67 dBA in the day/ evening/ night time.
- The background noise level at the rural residential Location 2 (i.e. Wallerawang) was relatively similar to the background noise level at Location 1, especially during the evening and night time measurements. Noise contribution during the day and evening time period included noise from insects and birds. Other sources of ambient sound at this site included: natural sounds (from wind noise, etc.) and distant vehicle traffic noise.
- Based on sound localisation using binaural hearing during the attended measurements, there was no evidence of noise originating from the north westerly direction, thus indicating that noise contribution from Lamberts North to the overall equivalent sound pressure level at this location was negligible. Given the buffer distance of at least 2.5 km between Location 2 and Lamberts North, and with the

- intervening topography, the operational noise impact during day time at this location is considered to be minimal or insignificant.
- From site observations at the south eastern site boundary of Lamberts North, noise was clearly audible from the mobile plant operating on Mt Piper/ Lamberts North. The noise varied and included sources such as engine noise from the dump trucks, reverse beeps from dozer/ trucks, bucket bangs of the dozer, loading of ash in the dump truck, etc.

The maximum predicted noise contribution resulting from the operation from four equipment plant at Lamberts North site at Location 1 and 2 were determined to be 38 dB(A) and 33 dB(A), respectively.

Table 9 Summary of predicted noise level against the noise criteria (dBA) - March 2016

Location	Predicted Noise	Day (7 am – 6 pm)	Evening (6 pm – 10 pm)^	Night (10 pm – 7 am) ^
1. Blackman's Flat	38	✓	✓	N/A
2. Wallerawang	33	✓	✓	N/A

[^] No operational activity during evening and night time periods

Based on the noise surveys conducted at the predetermined locations and noise prediction, the operational noise resulting from the operation of equipment and mobile plant at the Lamberts North site comply with the OEMP Lamberts North Ash Placement Project – Operational Environmental Management Plan (CDM Smith, 2013) at the representative residential receivers at Location 1 and Location 2. Consequently potential noise impacts from the operation of Lamberts North are considered to be effectively mitigated and managed, with no noise complaints received for the Lamberts North ash placement area during the third year of operation. Detailed results and comments are available in Appendix D and E.

6.2.3 Reportable Incidents

No reportable incidents have been recorded against operational noise for the reporting period.

6.2.4 Further Improvements

No further improvements have been identified for the next reporting period.

6.3 Soil Quality Monitoring

Soil quality monitoring is included in the Soil and Surface Water Quality Plan in Section 7.1.

6.4 Ecological Monitoring

6.4.1 Environmental Management

The Ecological Monitoring Program (EMP) of the OEMP seeks to address the specific requirements of the CoAs. The EMP provides for the requirements for the monitoring of aquatic ecology, in particular macro-invertebrates aquatic habitat in accordance with CoA B7. The ecological monitoring program was implemented in November 2012 prior to construction activities and then during construction in April 2013. Two sample sites were included in the program, NCR1 downstream of surface water discharge point and NCR2 which is downstream of the gauging site (WX22). The EMP aims to monitor and quantify the impacts on the ecology of Neubecks Creek and the associated riparian environment. The initial two reports included background information on the aquatic ecology of Neubecks Creek including the results of AUSRIVAS sampling and the assessment of aquatic habitat at both sampling sites. The reports assessed whether impacts to the aquatic ecology of Neubecks Creek may have

occurred following the baseline study. The program also provides a contingency plan for events that have the potential to pollute or contaminate groundwater.

The Ecological Monitoring Program is comprised of the following performance targets:

- The water quality at Neubecks Creek is not impacted by Lamberts North ash placement operations.
- Zero environmental incidents that relate to pollution of waters at Neubecks Creek.
- Erosion to be effectively managed on site and not have an influence and/or impact on surrounding lands outside the boundary of Lamberts North.

Performance criteria:

- Surface water monitoring results at Neubecks Creek will indicate no significant variations from historical baseline data.
- Ecological results at Neubecks Creek will indicate no significant variation from historical baseline data.
- No visual evidence of erosion and sedimentation impacts on Neubecks Creek following significant rainfall events.

6.4.2 Environmental Performance

As the aquatic life in Neubecks Creek is required to be monitored, changes in the water quality and trace metals at Neubecks Creek receiving water site (WX22), from pre- to post- placement were examined in the Aurecon Water Quality Monitoring Report (Appendix F). The Aurecon Water Quality Monitoring Report for September 2015 to August 2016 (Aurecon, 2016b) aimed to:

 Review and summarise the consultant report (Cardno, 2016) on the aquatic life changes in Neubecks Creek as per the Ecological Monitoring Program.

The study found that the statistical results indicated no change through time at NCR1 (upstream of Lamberts North site) and NCR2 (near the receiving surface water site WX22) that could conclusively be attributed to an impact of the Lamberts North dry ash placement area. These findings are consistent with the first post-placement Study (Cardno, 2015). There was no indication of effects of the elevated trace metal concentrations in the creek on aquatic ecology. Hence, no specific mitigation, impact minimisation or ameliorate actions were recommended.

A review of the Ecological Monitoring Program was recommended within the 2013-14 AEMR and was expected to be undertaken after the groundwater levels inside the ash placement area were known and the potential effects on receiving waters were better understood. Following the 2015-16 Lamberts North Water Quality Assessment (Aurecon, 2016b), it is considered that the conditions of the CoA in regards to Ecological monitoring have been met insofar that at least one pre-placement and two post-placement aquatic life surveys have been undertaken in Neubecks Creek for assessment of the potential effects of the Lamberts North water conditioned ash placement.

However, the OEMP states that monitoring will continue for up to five years following the commencement of ash placement within Lamberts North as the Ecological Monitoring Program adds value to the wider monitoring program and is expected to detect any large magnitude and/or cumulative impacts to aquatic biota, which would allow appropriate management actions to be implemented. Particularly as recent changes to the monitoring of aquatic ecology, including the addition of a further two macroinvertebrate control sites, will assist in identifying any potential impacts in the future. As such, the Ecological Monitoring will continue to be performed until at least 2018.

Based on site observations and information reviewed potential impacts from the operation of the Lamberts North Ash Repository have been effectively mitigated and managed.

6.4.3 Reportable Incidents

No reportable incidents have been recorded against surface water management for the reporting period.

6.4.4 Further Improvements

Further improvements as recommended in a critical review of and within the Neubecks Creek EMP (Cardno, 2015) have been identified for the next reporting period as:

• Continue planned spring ecological monitoring.

6.5 Air Quality Monitoring

6.5.1 Environmental Management

The Air Quality Management Plan (AQMP) is a sub-plan of the OEMP and seeks to address the specific requirements of the CoA relating to air quality. The AQMP provides for the requirements for the air quality monitoring program in accordance with D3 (d) and E18.

The Repository Site Management Plan (Lend Lease, 2015a) for Lamberts North operations proposes an Implementation Strategy in accordance with the Air Quality Monitoring Program, as required under the Projects CoAs and as outlined in the OEMP. The strategy includes specific site management pertaining to the transport and emplacement of ash, managing dust within the ash repository using an extensive sprinkler system and water cart applications, and continuous monitoring for dust/airborne particulates. Sprinklers and compaction are used to minimise fugitive dust from the Lamberts North ash placement area. Water trucks are used to manage fugitive dust from the haul roads.

Dust management within the site is also included in the responsibilities of all operations, including:

- Daily monitoring from weather station.
- Fly ash conditioning.
- Irrigation- sprinkler use. Water use target 54m₃/ha per day as 1800 litres per sprinkler per day.
- Water cart- wash-down of security roadways, haul road/s and vehicle access roads.
- Static dust monitors (4 g m-2 month-1 trigger level for site Units: g m-2 month-1).
- Ash placement operations
- Final and temporary capping of ash; and
- General maintenance of the ash placement area (Lend Lease, 2015a).

Dust suppression is a primary performance objective for ash placement activities. Dust suppression concerns all aspects of exposed ash and ancillary aspects of vehicular traffic during permanent capping and other activities. The primary dust suppression method on exposed ash is the use of sprinklers with water sourced from wash down ponds and the blow down towers. Sprinklers are also used for haul roads. Water source, volumes and sprinkler numbers are monitored daily by Lend Lease and reported to EnergyAustralia NSW on a monthly basis.

Areas without sprinkler coverage are managed using a water cart. Water cart coverage is also used for auxiliary roads. Water cart work procedures are defined in Lend Lease documentation (MP-WW-PC-712.6.6) as a plan and work procedure.

6.5.1.1 Sprinklers and Pumps

Details of methods associated with sprinklers and pumps are provided by work procedures *Sprinkler Technician Duties* MP-PC-712.3.1 and *Sprinkler System Operation* MP-PC-712.3.2 and in the Lend Lease monthly instructions. The primary performance objective for sprinklers and pumps are their availability and their use, together with appropriate application rates for the aspect of infiltration in order to mitigate an environmental incident. Records of use keep by staff undertaking environmental duties. This is done on a daily basis.

<u>Dust suppression – Lamberts North sprinkler system</u>

Water application (measured in sprinkler hours) is based on wind velocity, humidity and temperature. The water used for dust suppression in Lamberts North is sourced from the Mt Piper cooling water system- no clean water is used in this application.

The Repository Management Plan (Lend Lease, 2015a) provides a guide for sprinkler hours at an optimum of 4 hours per day during low evaporation at less than 3 mm per day to ensure that a target of 5 mm by irrigation application is not exceeded (Table 10).

Table 10 Guide for sprinkler hours

Water use guidelines	Water use guidelines	
>25o >20km/hr (10hrs/day)		
15-24o <20km/hr (8 hrs/day)	15o <20km/hr (<4 hours/day)	
15o <20km/hr (4 hours/day)		
Evaporation 3 – 7 mm per day	Evaporation < 3 mm per day	
Oct, Nov, Dec, Jan, Feb, Mar	April, May, June, July, Aug, Sept	

Operation of sprinklers in extreme hot and dry conditions requires extended irrigation hours

6.5.1.2 Air quality monitoring

Air quality monitoring is undertaken on a continuous basis. A Tapered Element Oscillating Microbalance (TEOM) (TSP/PM $_{10}$) is located in the northern end of Lamberts North and five dust gauges are located at various locations around the Mt Piper site and near Lamberts North. PM10 and PM2.5 are measured using one ambient monitor (high volume) Air Quality Monitoring Station (AQMS). The AQMS is located at Blackmans Flat. Dust monitoring results are recorded monthly with colour and textural observations.

Data from these depositional dust gauges, TEOM and AQMS provide a comprehensive assessment of potential dust impacts from Lamberts North Ash Repository.

Performance indicators recommended in the OEMP for air quality monitoring are as follows:

- Increase in Total Suspended Particulates (TSP) by > 2g/m2/month to a maximum of 3.5g/m2/month at dust deposition gauges outside the ash placement area
- PM10 annual average is <30μg/ m3 and 24 hour maximum does not exceed 50μg/m3

6.5.2 Environmental Performance

6.5.2.1 Dust suppression – Lamberts North Sprinkler system

Figure 4 reflects a relationship between sprinkler application and evaporation to identify that the target or maximum application rates for irrigation at 5 mm / day was achieved. Net irrigation was calculated by subtracting the daily evaporation from the daily sprinkler irrigation rate.

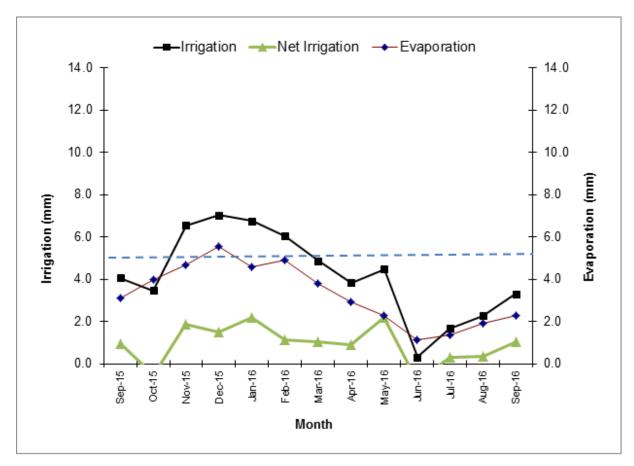


Figure 4 Efficacy of irrigation operations September 2015 - August 2016

6.5.2.2 Air quality monitoring

EnergyAustralia NSW undertakes dust monitoring using a series of ambient dust deposition gauges outside the Mt Piper Ash Repository including Lamberts North area, closer to residential areas.

Data from these depositional dust gauges provide a comprehensive assessment of potential dust impacts from Lamberts North Ash Repository. The current Mt Piper Ash Repository Lamberts North Air Quality Report (EANSW, 2016c) is provided in Appendix G and presents the dust data collected in the third year of operations of Lamberts North, from September 2015 to August 2016, and reviews the results against the requirements of the OEMP. The Annual Air Quality report also reviews the annual PM10 and PM2.5 data.

Dust gauge data from the 2015-2016 reporting period indicate that Lamberts North operations have not resulted in dust deposition above the OEMP levels that trigger the requirement to implement additional control measures. The five OEMP dust deposition gauges located outside of the Lamberts North ash repository recorded an annual average deposition rate of $0.8~g/m^2/month$ (as insoluble solids), which is below the OEMP trigger level. The combined monthly averages reached a maximum of $1.3~g/m^2/month$ in October 2015, March 2016 and April 2016 as shown in Figure 5.

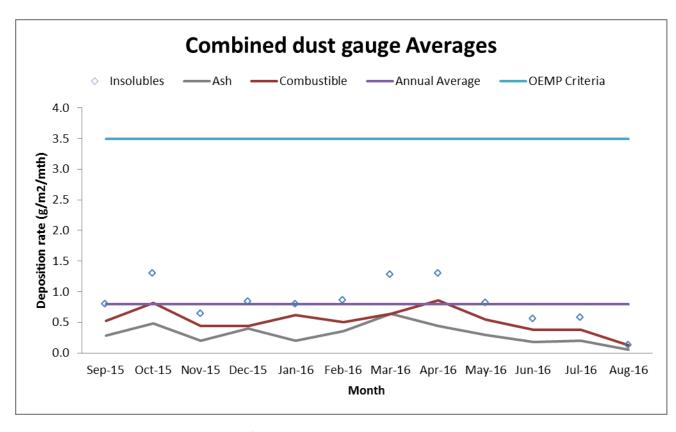


Figure 5 Combined averages for the 5 OEMP dust depositional gauges

The annual averages for the individual gauges varied between 0.6 and 1.5 g/m²/month (Figures 6-10). Investigations into the high result recorded in dust gauge 21 in April 2016 indicate that this was significantly and anomalously higher than the levels recorded at the other 4 OEMP dust gauges. Throughout the month of April, the wind blew from a predominantly South-Westerly direction with a total of 10.2 mm of rain recorded at the Mt Piper Power Station Weather Station over the month. Lend Lease operations for the aforementioned period were focused at Lamberts North and use of the southern boundary road for ash haulage, however no dust events were logged within their reporting system. As a result it is reasonable to conclude that the exceedance at dust deposition gauge 21 was not the result of Lamberts North ash placement but from other unknown sources.

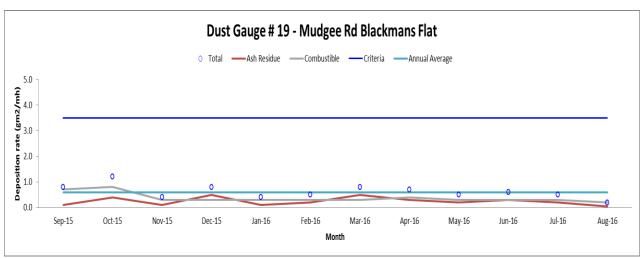


Figure 6 Depositional Dust Summary for Dust Gauge 19

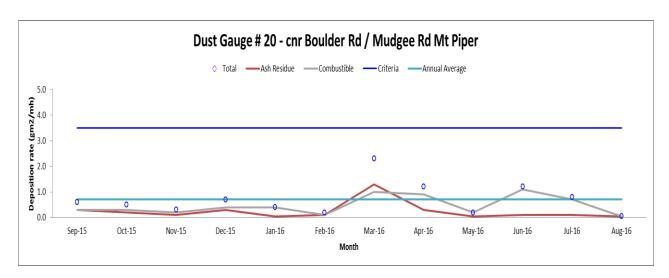


Figure 7 Depositional Dust Summary for Dust Gauge 20

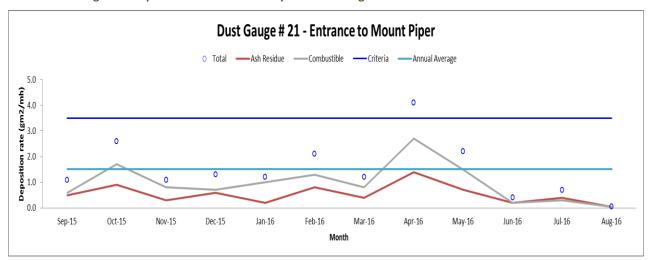


Figure 8 Depositional Dust Summary for Dust Gauge 21

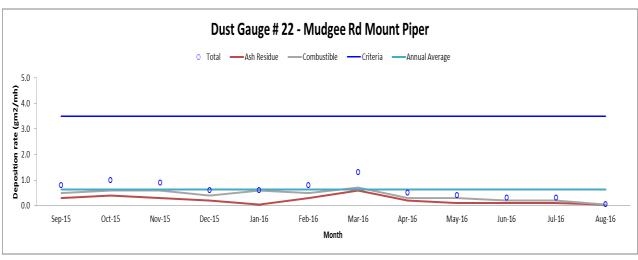


Figure 9 Depositional Dust Summary for Dust Gauge 22

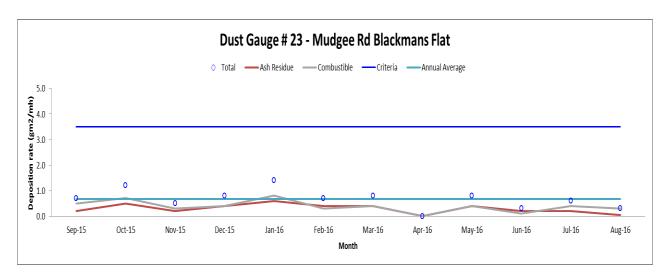


Figure 10 Depositional Dust Summary for Dust Gauge 23

Ambient air quality monitoring data has shown that the particulate emissions are generally well within the average TSP concentrations of $90\mu g/m3$ predicted in the Environmental Assessment (Figures 11 & 12). The daily and monthly data suggest that the actual impact on the sensitive receivers is no more than what was predicted.

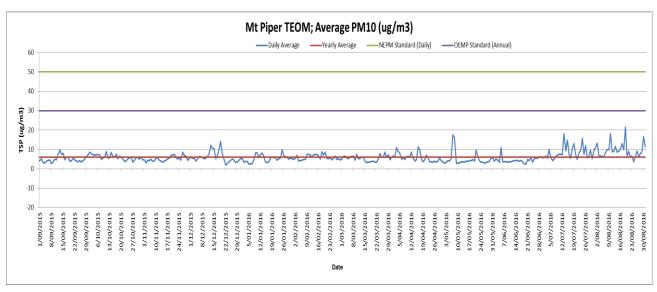


Figure 11 Average PM₁₀ data from the Mt Piper TEOM from September 2015 to August 2016

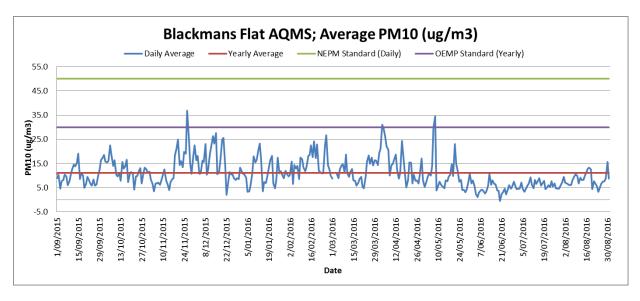


Figure 12 Average PM₁₀ data from the Blackmans Flat AQMS for September 2015 to August 2016

PM_{2.5} at Blackmans Flat Air Quality Monitoring Stations (AQMS) did reach the 24 hour maximum on one occasion — the 8th May 2016 (Figure 13). On this day ash placement was focused on the south-east side of the Lamberts North Ash Repository, with the dust suppression sprinklers in operation. Wind data recorded by Lend Lease also indicate that it was a still day with wind gusts reaching 12 km/hr and wind blowing from the North-east, which would indicate that the source of PM10 particulates would not be from Lamberts North as Lamberts North is situated to the north-west of the AQMS. Therefore, the high level of PM10 particulates recorded on the 8th May 2016 is likely to be from another source or sources.

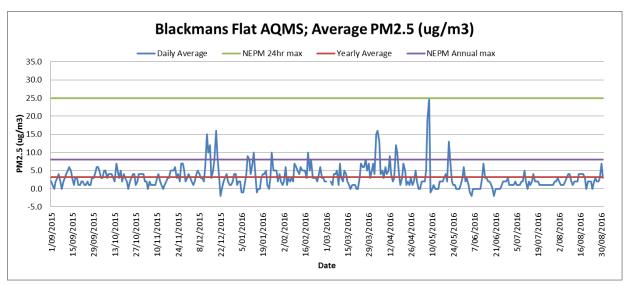


Figure 13 PM_{2.5} data from Blackmans Flat AQMS for September 2015 to August 2016

Records show that the National Parks and Wildlife Service (NPWS) and NSW Rural Fire Service (NSW RFS) performed two large hazard reduction burns in the Blue Mountains National Park near Leura and Glenbrook early May 2016 (NSW RFS, 2016). During this time, Sydney and many other locations in NSW recorded high daily PM2.5 levels, e.g. Richmond (83.4 μ g/m3), St Marys (93.2 μ g/m3) and Prospect (84.9 μ g/m3). These increases were largely attributable to the widespread hazard reduction burns performed during May to reduce the bushfire risk in NSW (OEH, 2016). As such, it is likely that the recorded exceedance for PM_{2.5} at Blackmans Flat AQMS was the result of the hazard reduction burns and not ash placement operations at Lamberts North.

These results indicate that Lamberts North is managed effectively for dust and as such is in compliance with CoA D3 (d) and E18. Based on site observations and information reviewed potential impacts from the operation of the Lamberts North Ash Repository have been effectively mitigated and managed.

6.5.3 Reportable Incidents

No reportable incidents have been recorded against air quality management for the reporting period

6.5.4 Further Improvements

No further improvements have been identified for the next reporting period.

6.6 Waste Management

6.6.1 Environmental Management

The Waste Management Plan (WMP) is a Sub Plan of the OEMP. It seeks to address the specific requirements of the CoA relating to waste, and the Environmental Protection Licence (EPL) 13007 for the Mount Piper Power Station. The WMP addresses waste management on site, including CoA D2 (g), E23, E24 and E25. It provides a framework for EnergyAustralia NSW, its contractors and vendors to manage waste and to minimise the potential for adverse impacts to sensitive receivers during the operation of the Project and is comprised of the following targets:

- To ensure waste at the Lamberts North Ash Repository is managed in accordance with the conditions of EPL 13007.
- To ensure waste generated on site is recycled or disposed of in accordance with this Sub Plan.

Performance criteria:

- No waste generated outside the premises (Mount Piper Power Station) is received at the premises for storage, processing, reprocessing or disposal, except as permitted by the licence or an exemption certificate.
- Evidence of a recycling system in use and site-generated waste being disposed of to an appropriate facility.
- Waste management details are recorded in the monthly environmental report.

Waste management is guided by the principle that waste shall not be disposed of at the ash repository, unless expressly permitted by the Environmental Protection Licence 13007. In addition, all waste materials are assessed, classified, managed and disposed of in accordance with Environmental Guidelines: Assessment, Classification and Management of Liquid and Non-liquid Wastes (EPA, 2014). Waste generated by site personnel (including maintenance wastes such as oils and greases) are collected on a regular basis by a specialist contractor to be recycled or disposed of at an appropriate offsite facility.

All employees including contracted staff involved in the Lamberts North operations are made aware of the waste management procedures as outlined in the OEMP sub-plan during their site induction and project specific briefings. Waste-related documents and records are developed to reflect adherence to these protocols, thereby providing the foundations for a transparent approach to waste management. The OEMP provides further guidance and detail on specific waste streams and applicable management measures (OEMP Section 6.8).

6.6.2 Environmental Performance

Lend Lease operations were assessed for compliance against the waste management OEMP targets for the 2015-2016 reporting period, based on the 6-Monthly Internal Audit, Lend Lease Monthly Client Reports and site observations. No non-conformances were identified. Waste from fabric filter re-bag works (i.e. fabric filter bags, stainless steel clips and mild steel caps) commenced being placed within the relevant waste disposal area of Lamberts North in May 2016, as indicated by Table 11. As such, ash and fabric filter bags were the only waste to be deposited at Lamberts North during the reporting period. Both of these wastes were deposited in accordance with EPL 13007 and transportation recorded in accordance with the OEMP.

Table 11 Waste record of Wastes and recycling placed within Lamberts North Ash Placement area

Month	Stainless Steel Clips	Mild Steel caps	Fabric Filter Bags
September 2015	0	0	0
October 2015	0	0	0
November 2015	0	0	0
December 2015	0	0	0
January 2016	0	0	0
February 2016	0	0	0
March 2016	0	0	0
April 2016	0	0	0
May 2016	1319	1319	1319
June 2016	1031	1031	1031
July 2016	1158	1158	1158
August 2016	1368	1368	1368
Total	4876	4876	4876

The OEMP requirements for waste management have found to be compliant.

6.6.3 Reportable Incidents

No reportable incidents have been recorded against waste management for the reporting period.

6.6.4 Further Improvements

No further improvements have been identified for the next reporting period.

6.7 Heritage Management

6.7.1 Environmental Management

Project Approval 09_186 contains CoA's concerning heritage management in Part B - Prior to Construction (B5 (f)) and Part C - During Construction (C8 - 9). These conditions are managed under Section 5.6 of the CEMP. The Project has progressed into the operational phase and CoA Part B and C no longer apply.

Whilst there are no specific CoAs for Project Approval 09_0186 for Part E – During Operations, regarding Heritage Management, all Lend Lease personnel are educated on their due diligence duties in respect of the protection of Aboriginal and non-indigenous heritage sites and items.

6.7.2 Environmental Performance

No additional sites have been recorded within the vicinity of the Lamberts North Project Area

6.7.3 Reportable Incidents

No reportable incidents have been recorded against heritage management for the reporting period.

6.7.4 Further Improvements

No further improvements have been identified for the next reporting period.

7. Water management

7.1 Groundwater Monitoring

7.1.1 Environmental Management

The Groundwater Management and Monitoring Plan (GMMP) is a sub-plan of the OEMP and seeks to address the specific requirements of the CoA D3 (b), E15 and E17. The hydrological monitoring program was incorporated into the GMMP because of the change in design to Lamberts North addressed in the Consistency Report (SKM, June 2012). Groundwater modelling (CEMP, CDM-Smith, June, 2012) demonstrated that the water in Huons drain is largely groundwater from the intersection of Huons Void with the groundwater table. The groundwater model was able to determine that groundwater flows in a north easterly direction across the site. The GMMP is comprised of the following targets:

• The quality of water underlying the site is not impacted by the Lambert's North Ash Placement operations.

Performance criteria:

• There will be no significant long-term variation in groundwater quality from historical baseline quality values (as measured from existing monitoring wells on site) that are attributable to ash placement operations at Lamberts North (data available in OEMP Appendix B Table 7-4).

Groundwater Water Quality Monitoring will be analysed at a NATA Accredited Laboratory by a qualified professional.

The GMMP provides for the requirements for the ongoing groundwater monitoring program in accordance with CoA E15. The GMMP was established and implemented in October 2012 prior to construction activities and in addition to the existing monitoring regime for Mt Piper ash repository. Water samples taken at the bores-MPGM4/D1, D8, D9, D10, D11, D15, D16, D17, D18 and D19 provide information about groundwater flow under Lamberts North ash placement area within the Mt Piper ash repository (Figure 3).

The GMMP provides the procedures and protocols that apply to the monitoring and testing of water quality and involves monthly sampling of existing long-term bores associated with Mt Piper ash repository and new bores located south of Huon Gully. Bore D9 is found outside the ash placement area and east of Huon Gully and south of Neubecks Creek and bore D8, north of Neubecks Creek. The Mt Piper ash placement area bores (MPGM/D10 and D11) on the western side of the ash placement area are used to monitor inflows from Mt Piper to the Lamberts North placement in Huon Gully. Bore D1 is north of Huon Gully and is used to detect seepage from the north-eastern Mt Piper brine placement. The groundwater bores D1, D8 and D9 are used to detect and warn of leachates that may enter Neubecks Creek. The GMMP also provides a contingency plan for events that have the potential to pollute or contaminate groundwater.

7.1.2 Environmental Performance

The Water Quality Monitoring Report for September 2015 to August 2016 (Aurecon, 2016b) aimed to:

- Review whether the water quality in groundwater meets the relevant water quality criteria.
- Assess and report on the third year of monitoring of groundwater quality and depth of the water table at all monitoring sites

The assessment of groundwater quality found that:

- Groundwater levels for the recently installed embankment bore D20 are similar to that found at bore D11, and about 5 m below the bottom of the ash. The close relationship between the D20 and D11 groundwater levels indicates that the groundwater level under the ash is determined by the up-gradient flows from the Mt Piper area.
- A continuing lack of groundwater level increase at D1 was reported and is likely the result of prevailing
 dry weather conditions. This, together with the D20 levels being well below the ash, indicates a limited
 input of salts and trace metals could be expected from the Lamberts North ash placement to the local
 groundwater.
- There was no notable change in trace metals within bores D1 and D9 that could be associated with Lamberts North ash placement operations. All trace metals at D1 were lower than at D20, except iron, boron, nickel and manganese. The increases in these four trace metals are higher than could be explained due to water conditioned leachates or mine spoil. Therefore, it is suggested that the possible source of these trace metals is changed conditions in the northern section of the rubble drain due to lower groundwater inflows caused by prolonged dry weather potentially allowing pyrites in the coal waste on the bottom of the mine void to become oxidised and release trace metals into the rubble drain groundwater.
- The chloride, salinity and sulphate concentrations at D9 have also increased indicating that the D10 chloride plume has potentially reached D9¹. However, the trace metal concentrations at bore D9 met the ANZECC groundwater guidelines or local goals, with the exception of boron. The iron and nickel increases recorded within bore D9 triggered the warning level (i.e. the 50th percentile was greater than the preplacement 90th percentile) and likely originates from the underground coal mine inflows to bore D10 with potentially some additional input attributable to potentially brine leachates. However, the elevated concentration at D1, together with potentially some input from the mine spoil / coal waste area could explain the small increase at D9. All the concentration at bore D8 were lower than the trigger values; while the small chloride increase at bore D8, from pre-placement at Lamberts North to present day, indicates some of the chloride reaching bore D9 has flowed under Neubecks Creek, via the coal seam to reach the groundwater sampled by D8.
- No adverse effects of the Lamberts North site could be identified and no ameliorative measures are indicated.

Detailed results and comments are available in Appendix F. Based on site observations and information reviewed potential groundwater impacts from the operation of the Lamberts North Ash Repository have been effectively mitigated and managed.

7.1.3 Reportable Incidents

No reportable incidents have been recorded against groundwater managed for the reporting period.

7.1.4 Further Improvements

Further improvements have been identified for the next reporting period as:

- Investigate the potential source of the elevated trace metal concentration in bore MPGM4/D20 by:
 - Obtaining a further 12 months of groundwater data from the bore.

-

¹ N.B.: the cause for the high chloride levels at bore D10 is currently under investigation.

- Measuring the concentration of dissolved oxygen in bore D20, and sample the concentration in bores D1, D9, D10, D11 and D19 as well as inside the Lamberts North drainage line to allow for comparison.
- Assessing the effects, if any, of infiltration through the ash placement due to rainfall runoff seepage through the bottom of the unlined pond in the ash area.
- Continue routine monthly monitoring at all groundwater bores to confirm they meet the OEMP requirements.

7.2 Surface Water Quality Monitoring

7.2.1 Environmental Management

The Soil and Surface water quality Plan (SSWMP) is a sub-plan as outlined in the OEMP and addresses the specific requirements of the CoA D3 (c) and E16. The SSWMP addresses soil and water cycle management on site, including a surface water monitoring program at receiving waters is comprised of the following targets:

- The water quality at Neubecks Creek is not impacted by Lamberts North ash placement operations;
- Zero environmental incidents that relate to pollution of waters at Neubecks Creek.
- Erosion to be effectively managed on site and not have an influence and/or impact on surrounding lands outside the boundary of Lamberts North.

Performance criteria:

- Surface water monitoring results at Neubecks Creek will indicate no significant variations from historical baseline data.
- Ecological results at Neubecks Creek will indicate no significant variation from historical baseline data.
- No visual evidence of erosion and sedimentation impacts on Neubecks Creek following significant rainfall events.

All runoff water falling on Lamberts North is contained in clean and dirty water sediment ponds and forms the primary source of water for dust suppression on exposed ash and capped areas as well as irrigation of the revegetated areas. The CoAs stipulate that a monitoring program must be implemented to record and observe water quality and potential impacts from repository operations on regional surface waters. The Operational Environment Management Plan for Lamberts North requires sampling at three locations (Figure 3)- Mt Piper licenced monitoring point LDP01, Neubecks Creek (WX22) and upper Neubecks Creek (NC01), to ensure operations are not impacting on catchment surface waters, and to comply with Section 120 of the *Protection of the Environment Operations Act 1997* and subsequently Mt Piper's EPL.

As the aquatic life in Neubecks Creek is required to be monitored, turbidity, nutrients, dissolved oxygen and temperature are included in the monitoring program. Changes in the water quality and trace metals at Neubecks Creek receiving water site (WX22), from pre- to post- placement were examined in the Aurecon Water Quality Monitoring Report.

7.2.2 Environmental Performance

The Aurecon Water Quality Monitoring Report for September 2015 to August 2016 (Aurecon, 2016b) aimed to:

• Review whether the water quality in surface and groundwater meets the relevant water quality criteria.

 Assess and report on third post-placement year of water quality monitoring at the Mt Piper surface water discharge point at the Holding Pond and in Neubecks Creek at NC1 and WX22

The assessment of surface water quality can be found in Appendix F and is summarised below:

- The changes shown during the relatively short pre- to post-placement period demonstrate that the
 complexity and intermixing of local surface water makes it difficult to differentiate between impacts of
 Lamberts North to other sites and whether or not the Lamberts North ash placement has affected
 Neubecks Creek.
- There were no exceedances of the Local or ANZECC (2000) guideline trigger values at the Neubecks Creek
 Gauge (WX22) receiving water site. The nickel concentration essentially remained unchanged from the
 2014/15 concentration but still met the locally derived surface water guideline for the Lamberts North
 site.
- An increase in the iron concentration was observed at the upstream site (NC01), which is likely related to
 local changes in up-gradient coal mine groundwater inflows to Neubecks Creek, which have become
 evident at bores D1 and D9.
- Only copper exhibited an elevated concentration at the background site, Mt Piper Final Holding Pond (LDP01), which has decreased since pre-placement.

Based on site observations and information reviewed potential surface water impacts from the operation of the Lamberts North Ash Repository have been effectively mitigated and managed.

7.2.3 Reportable Incidents

No reportable incidents have been recorded against surface water management for the reporting period

7.2.4 Further Improvements

Further improvements have been identified for the next reporting period as:

 Continue the routine monthly monitoring at Neubecks Creek surface water site to confirm that the water quality meets the requirements of the OEMP.

7.3 Hydrological Monitoring

The hydrological monitoring program was incorporated into the GMMP because of the change in design to Lamberts North addressed in the Consistency Report (SKM, 2012), as indicated in Section 5.5.

7.4 Erosion and Sediment Control

7.4.1 Environmental Management

The Soil and Surface water quality Plan (SSWMP) is a sub-plan as outlined in the OEMP and addresses the specific requirements of the CoA D3 (c) and E16. The SSWMP addresses soil and water cycle management on site, including a sediment and erosion control plan and is comprised of the following targets:

• Erosion to be effectively managed on site and not to have an influence and/or impact on surrounding lands outside the boundary of Lamberts North.

Performance criteria:

 No visual evidence of erosion and sedimentation impacts on Neubecks Creek following significant rainfall events

Report Title: Mt Piper Ash Placement Project Lamberts North Annual Environmental Management Report 2015-2016

• Establishment of procedures for maintenance of temporary and permanent silt and sediment control structures within the site.

Operational activities have the potential to increase sedimentation throughout the site. The OEMP details the mitigation measures to control sedimentation. The Project has strict controls in place to mitigate against impacts to the surrounding environment. A concept Erosion and Sediment Control Plan (ESCP) was developed as part of the Water Management System (WMS) for the Project. The Plan ensures appropriate controls are implemented to keep clean stormwater separate from water that has come into contact with ash on site during the operation period. All water falling on ash-exposed areas will be directed toward containment systems within the site, and reused.

Lamberts North ash operational activities have the following water management aspects:

- Clean water collected from permanently capped batters or laybacks, will be collected in a strategically located pond and either utilised for dust suppression and/or released to Neubecks Creek when required;
- Dirty water will be collected in sediment ponds strategically located within the ash placement site;
- Sediment from clean water detainments will be removed, when necessary as a part of standard maintenance practice;
- Dust suppression and irrigation water will be sourced from dirty and clean water ponds respectively, and various ponds available from Mt Piper Power Station to facilitate water reuse where possible;
- Sediment control techniques such as sediment control fences will be installed in areas prone to erosion;
- Slopes and batters will be properly engineered to control surface water runoff including the management and maintenance of surface drainage lines; and
- The project design will incorporate detainment and containment of surface water and erosion control.

Consequently, all surface water containment within the ash repository site will be engineered to ensure their location and size is appropriate and their operations are risk assessed.

7.4.2 Environmental Performance

Management of the ash benches is with the primary principle of eliminating uncontrolled runoff over any batter. All benches in the Lamberts North area are graded west to ensure security against a breach from any external boundary. All surface water runoff from the ash footprint of Lamberts North is managed within the boundary of the ash placement area.

The location of water retention within North Lamberts North has remained unchanged since 2014 in that surface water flow is retained over the original drainage line installed on the base of the placement site. All water collected on the North Lamberts North ash placement site is directed to the west side retention location. Free water is drained through the ash via a furnace bottom ash drainage line previously installed at the original floor level of the North Lamberts North placement area (Plate 1). Seepage collected via a pipe drainage line reports to the lined LN Pond 2 (Plate 2).

Based on site observations and information reviewed potential impacts from the operation of the Lamberts North Ash Repository on erosion and sediment control have been effectively mitigated and managed.



Plate 1 View south along the excavated Lamberts North drainage line circa 2014. Courtesy: Lend Lease



Plate 2 View north over LN Pond. Courtesy: Lend Lease

Lamberts North Ash Placement Project

2015 - 2016

7.4.1 Reportable Incidents

No reportable incidents have been recorded against erosion and sediment control for the reporting period.

7.4.2 Further Improvements

No further improvements have been identified for the next reporting period.

8. Landscape and Revegetation

8.1.1 Environmental Management

The statement for landscape environmental management is provided in the Lend Lease Site MP-PL-701 Ash and Dust Repository and Brine Management Plan Mt Piper Power Station and Lamberts North Version 08, dated August 2014. This document has been developed in accordance with CoA D3e) and Section 6.7 of the OEMP.

The Mt Piper Ash Repository, including Lamberts North, has a series of comprehensive water management processes. All these affect the progress of Landscape and Revegetation.

- clean water (free of ash) off permanently capped batters and laybacks
- surface water from exposed ash
- groundwater inflows from the catchment
- irrigation and dust suppression water sources
- ash conditioning water sources
- groundwater outflows from the repository site.

The principle management aim is to mitigate risk against storm damage and the potential for uncontrolled flow patterns. Several basic operational objectives are involved:

- 1) detainment and containment
- 2) mitigation of all runoff over batters (internal or external)
- 3) control of slope to mitigate erosion
- 4) water reuse and recycling

The first a level of detainment is initially derived using the ash placement benches, with off-flow-structures subsequently placed at intervals down-slope. Management structures include the use of grades at 1%, sumps or pond detentions. Items 1-3 (detainment, mitigation and control) provide for our primary principle of catchment management – that is to detain water high in the landscape. This applies to all areas, including completed and capped areas and it is necessary to develop a staged or cascade system with retention from the highest elevation. This has been our environmental operational policy since 2006 and detainment, mitigation and slope control are now a normal practice for the repository teams. Calculations indicate this control measure of integrated slopes and detentions built into the exposed ash placement benches will provide a buffer of up to 70 mm rainfall before this water when detained will need to flow across to runoff collection infrastructure.

Prior to 2006, the containments across the Mt Piper site were traditionally located at the base of the ash pads, to the east of the site and in basins naturally available. A lack of design management ultimately resulted in significant damage to benches and pads due to uncontrolled water flows. Since implementing the policy of detainment, mitigation and slope control the losses of ash form due to wash-out damage has been reduced significantly. Consequently, there is a difference in management with ash movement is regarded as erosion and water movement is regarded as flow. Ultimately the principle for management is to promote controlled water flow rather than movement of ash or sediment with the latter associated with erosion.

The current management principle for water management is to construct ash benches so that water flow is directed (controlled) and that no water flows over or breaks a batter. Exit flows are solved by using each ash bench to contain water with where possible a controlled exit. Implementation of this principle has been successful since 2008 for the brine benches at RL 963 m covering the B1-B4 area of 5.2 ha. Retention is via a lined sump that can control and retain 70 mm rainfall duration without damage downslope with use of piped outflow.

Report Title: Mt Piper Ash Placement Project Lamberts North Annual Environmental Management Report 2015-2016

8.1.2 Environmental Performance

A high level strategic plan is in place for future capping and rehabilitation of Lamberts North and will be reviewed as required. A more detailed Revegetation Strategy Plan for Lamberts North is not likely to be required until Lamberts North has reached a level where it can be contoured in with the batters on Mt Piper Area 1.

Lend Lease has commenced rehabilitation on the north east embankment of Lamberts North. Progressive revegetation will occur on the batters and laybacks as required as ash placement commences. The current rehabilitation practices appear to be effective with no evidence of major erosion issues on the embankments and laybacks.

Performance targets:

• Develop and reconstruct landscape to minimise the visual impacts of ash placement area by ensuring long-term stabilisation of the site and compatibility with surrounding landscapes through revegetation.

Performance indicators:

- Site inspections records to confirm ash placement and compaction targets are being achieved.
- Evidence of long-term water management plan that integrates the concepts of land revegetation mad rehabilitation
- Evidence of established revegetation and monitoring program to meet short and long-term goals
- Physical coverage of exposed ash on all external batters and boundaries capped with suitable material.

The majority of the OEMP requirements with respect to landscaping/revegetation were found to be not applicable given ash has yet to reach the design RL (940 m AHD). However, the interim landscaping/revegetation activities undertaken are considered to be in line with the relevant OEMP target, given the project's progress to date.

8.1.3 Reportable Incidents

No reportable incidents have been recorded against landscape and revegetation management for the reporting period.

8.1.4 Further Improvements

No further improvements have been identified for the next reporting period.

9. Community

EnergyAustralia NSW maintains a 24 hour hotline for the public to report incidents, complaints or enquiries with contact details available on the EnergyAustralia website.

EnergyAustralia records the details of all complaints received in a Complaints Register.

The register includes:

- The date and time of the complaint
- The means by which the complaint was made (e.g. telephone, email, mail, in person)
- Any personal details of the complainant that were provided
- The nature of the complaint
- The time taken to respond to the complaint
- Any investigations and actions taken in relation to the complaint
- If no action was taken in relation to the complaint, the reason(s) why no action was taken.
- Any follow-up contact with, and feedback from, the complainant

The Contract Administrator, Site Manager and the Environmental Representative ensure that the community relations protocols are communicated to all project personnel involved in the complaints process and that appropriate training covering the protocols is established in site inductions.

The key elements of the on-site complaints management protocol are outlined below:

- All persons wishing to register a complaint to operations personnel will be politely directed to the Commercial Manager, in line with EnergyAustralia NSW's existing complaints procedure.
- The Support Services Leader will deal with the complaint and take down particulars of the complaint as per the criteria listed on the complaints register. Action will then be taken to resolve the issue whilst ensuring that all correspondence relating to the issue is documented. All attempts will be made to resolve the issue on the same day, however if this is not possible, the complainant will be updated regularly on the progress of the matter.
- Written and phone complaints will be directed to the Support Services Leader who will take down the
 particulars of the complaint as per the criteria listed on the complaints register, and will ensure that the
 complaint is actioned as quickly as possible.

There is a Community Reference Forum that consists of representative from key surrounding areas to Mt Piper Power Station are invited and provided with updates. There are regular attendees from both Blackmans Flat and Pipers Flat, adjacent to the Lamberts North ash placement area. Minutes of these meetings are published on the EnergyAustralia website.

9.1 Community complaints

No complaints were recorded against operations at Lamberts North in the period from September 2015 to August 2016.

10. Inspections and Audits

As stated in the OEMP, Environmental inspections will be undertaken by the Environmental representative and Site Manager, in accordance with the program outlined in Table 12. The inspections assist to identify areas where improvements to the environmental performance of the Stage 2 operations can be achieved. Further detail is provided in section 3.7 of the OEMP. Reports from inspections undertaken are submitted to and reviewed by EnergyAustralia NSW monthly, with all areas discussed in detail during regular client/contractor meetings.

Table 12 Environmental inspection program

Potential impact	Locations	Frequency	Reporting	Responsibility
	Potential impacts listed in	Daily	Site inspection report	Contractor
General Environmental Impacts	environmental plans and the environmental risk assessment	Weekly	Weekly environmental inspection checklist and monthly report	Contractor
Erosion and sedimentation	Potential erosion, surface water pollution	After a significant rainfall event (e.g. > 25 mm in 24 hours)	Site inspection report	Contractor
Air, noise and water	Various	As specified in plans	Weekly environmental inspection checklist and periodic monitoring reports	Contractor EA NSW/specialist

Six monthly audits will be undertaken, in accordance with the AS/NZ ISO 19011:2003 – Guidelines for Quality and/or Environmental Management Systems Auditing. The audits will incorporate procedures for rectifying any non-compliance issues, and will provide mechanisms for recording environmental incidents and the subsequent actions taken.

10.1.1 Environmental Management

An independent Environmental Compliance audit was undertaken by a specialist consultancy in September 2014, following the first twelve months of operation in accordance with CoA E22. The independent specialist's report detailed actions proposed in relation to EnergyAustralia NSW's operational schedule and on-site activities, and included a review of compliance with all requirements under the Project Approval and the OEMP.

Desktop audits are performed on a monthly basis by the contractor and are summarised in their Monthly contractor review (Lend Lease, 2015b; 2016). The desktop audits are performed in accordance with the AS/NZ ISO 19011:2003 - *Guidelines for Quality and/or Environmental Management Systems Auditing* and review the contractor's performance in accordance with their EMS, the implementation of the OEMP and effectiveness of the management measures.

The Environmental Representative will perform at least one audit on an annual basis. These audits are performed in accordance with the AS/NZ ISO 19011:2003 - *Guidelines for Quality and/or Environmental Management Systems Auditing* and also review the contractor's performance in accordance with their EMS, the implementation of the OEMP and effectiveness of the management measures.

Report Title: Mt Piper Ash Placement Project Lamberts North Annual Environmental Management Report 2015-2016

10.1.2 Environmental Performance

10.1.2.1 Independent environmental audit

The independent environmental audit (Aurecon, 2014) was carried out generally in accordance with the requirements of ISO 19011:2002 Guidelines for Quality and or Environmental Management Systems Auditing. The audit found that the operation of Lamberts North was generally in compliance with the requirements of the approval and with the other licences and approvals that are applicable to the project. Two partial compliances were identified, along with a few opportunities for improvement, which indicates that EnergyAustralia NSW is generally compliant with Conditions of Approval, but requires some modification to ensure full compliance is obtained. At the time, it was acknowledged that EnergyAustralia NSW is still transitioning the website and documents which were prepared when Delta Electricity was the proponent. The partial compliances and opportunities for improvement can be characterised as administrative issues which can be easily rectified. An update on the progress of actions taken to resolve the audit findings is provided in Table 13.

Table 13 Findings from Independent Environmental Compliance Audit (Aurecon, 2014a)

No.	Ref.	Summary of Finding	Category	Recommendation	Proposed action	Responsibility	Planned Completion Date	Status
1.	3.1	Condition of Approval B10 requires the Proponent to establish and maintain a website for the provision of electronic information associated with the project. A project website is available for the Lamberts North Project which includes a link to the DP&E website, which hosts the Environmental Assessment, Submissions report and Conditions of Approvals. However no other information relating to the project progress, for example the OEMP and newsletters is available	Partial C	It is recommended that non-confidential project related documentation is added to the website to ensure full compliance with this condition.	EA website to be updated to include the progress of project and OEMP.	Environment Officer	07/10/2014 31/08/2017	After finalising the update of the OEMP, EnergyAustralia NSW will make all documents related to the Project publically available on a project specific page on the EA website. This webpage is currently in development and is anticipated to be functional by the end of the 2016-17 reporting period.
2.	3.2	Condition of Approval B11 requires that prior to the construction of the project, a 24 hour contact number(s), a postal address for written complaints and enquiries and an email address be available, which would then be available during construction and operation. Currently only a 24 hour contact number is available on the project website.	Partial C	It is recommended that the postal address and email address be added to the project website to ensure full compliance with this condition. It is acknowledged that an email and postal address was available during construction while the project was be managed by Delta Electricity and that the information from the Delta Electricity website is still being transferred onto the EnergyAustralia website.	The postal address and email address will be added to the EA website. A 1800 number will also be organised for the website.	Environment Officer	30/10/2014 COMPLETE	The updated postal address, email address and 1800 number have been added to the website.

No.	Ref.	Summary of Finding	Category	Recommendation	Proposed action	Responsibility	Planned Completion Date	Status
3.	3.3	Condition of Approval B11 requires that a Community Information Plan be prepared, which sets out the community communications and consultation processes to be undertaken during construction and operation of the project. The Lamberts North Ash Placement Stakeholder Communications Plan was prepared specifically for the project; however the document still references Delta Electricity and lists the Delta Electricity email address and website.	OI	The Communication Information Plan should be updated to reflect the new owners and ensure that all references to Delta Electricity and the previous Delta websites, email addresses are removed and replaced with relevant EnergyAustralia NSW information. It is acknowledged that EnergyAustralia NSW has an active Community Forum and that the community are aware of the main EnergyAustralia NSW contact person with regards to community issues.	The CIP and associated links are to be updated to reflect EnergyAustralia NSW as the new owner.	Commercial Manager	30/06/2016 COMPLETE	The condition calls for the Community Information Plan (CIP) to be developed and approved by the Director-General prior to the commencement of works. As such, the CIP was developed and received approval on the 01st December 2012. The administrative and contact details have been amended.
4.	3.4	Condition of Approval D2 requires that the Proponent prepares and implements an Operational Environmental Management Plan (OEMP) to detail an environmental management framework, practices and procedures to be followed during operation of the project. An OEMP was prepared for the project and approved by the Department of Planning while still under the management of Delta Electricity. The OEMP still reflects the Delta Electricity information, in particular websites and email addresses.	OI	It is recommended that the OEMP be updated to reflect the new owners and ensure that all references to Delta Electricity and the previous websites are updated.	The OEMP and the associated links are to be updated to reflect EnergyAustralia NSW as the new owner.	Environment Officer	30/06/2016 COMPLETE	The OEMP has been updated to reflect the new owners and all references to Delta Electricity and the previous websites have been removed.

2015 - 2016

No.	Ref.	Summary of Finding	Category	Recommendation	Proposed action	Responsibility	Planned Completion Date	Status
5.	3.5	Condition of Approval E2 refers to emergency situations when ash placement operations can occur outside of standard workings hours. E3 to E6 outlines the reporting requirements in the even that emergency ash haulage is required.	OI	Plan within their Environmental Management Plan which covers emergencies related to the ash and dust plant, however it does not specifically include the procedure for out of hours operation. It is recommended that an emergency plan specifically related to ash placement outside regular hours be developed and includes a flow chart within Lend Lease document "Ash Placement Area Emergency Procedure MP-PC-736" covering the conditions of approval E2 – E6 to make the procedure easier to follow.	The Lend lease Emergency Plan is to be updated to include out of hours operation at Lamberts North and associated planning.	Contractor	30/10/2014 COMPLETE	Lend Lease have updated their Emergency Plan in accordance with this recommendation.

No.	Ref.	Summary of Finding	Category	Recommendation	Proposed action	Responsibility	Planned Completion Date	Status
6.	6.1	The Environmental Assessment states that no Aboriginal sites would be affected at Lamberts North or Lamberts South study areas as part of the Mt Piper Ash Placement Project. The proximity of the two previously recorded sites will require the use of appropriate measures to avoid any inadvertent impact.	OI	The Environmental Assessment (SKM, August 2010) lists AHIMS sites that have been labelled with "permit to destroy". The Land Management Plan (23/01/2014) also includes a list of AHIMS items; however these sites were not identified by site number and it unclear whether these are the same sites previously identified. It is prudent to ensure that the sites are correctly identified and consistent with what was identified in the Environmental Assessment to ensure that the sites are no inadvertently impacted in the future.	The land management plan is to be updated to correctly identify the sites.	Environment Officer	30/06/2016 COMPLETE	The Land Management Plan and the Aboriginal and Non-Indigenous Heritage Management Plan were updated to reflect the latest search of AHIMS, which was performed in early 2016.
7.	6.2	The Environmental Assessment states that Locations 1, 2 and 4 would experience no visual impact, and that visual impacts from Locations 5 and 6 would be low to moderate, given their proximity to the proposed development and existing land use.	OI	Figure 5.1 in the OEMP currently includes the locations for dust gauges, boreholes, surface water monitoring sites and two noise monitoring locations. It is recommended that this figure also displays all visual impact locations. These are identified as viewpoints 1-6 in the Environmental Assessment.	The OEMP is to be updated to include Locations 5 and 6 on Figure 5.1.	Environment Officer	30/06/2016 COMPLETE	Instead of modifying Figure 5-1 to include the visually sensitive sites, Figure 5-2 Potentially Visually Sensitive Sites in the Study Area was inserted into the OEMP.

10.1.2.2 Six-monthly audit

Desktop audits are performed on a monthly basis by the contractor and are summarised in their Monthly contractor review. Table 14 provides an example of the findings from the monthly desktop audit, reported to the Contract Administrator during the monthly contractor review in May 2016.

Table 14 Summary of findings from monthly desktop audit for May 2016 (Lend Lease, 2016)

Item	Category	Performance Criteria	Performance Result	Comments /	Status
No.				Actions	
Ash Pla	cement				
1a	Ash	As per repository management	Fresh Ash to Lamberts North South		N/A
	Placement	plan	End		IN/A
b	Ash Tonnage	Ash to Repository	55,655		
С	Ash Moisture	Optimum Moisture Content	Optimum Moisture Content (OMC)		
		Fresh Water = 18-20%	Fresh Water = Average 17.3%		Compliant
			(14.4-19.5%)		Compilant
		Brine Water = 14-16%	Brine Water = 16%		
d	Field	DCP values not less than 3	Week 1 (T1=4) (T2=2)		
	Compaction	Test results report weekly	Week 2 (T1=3) (T2=3)		
	Testing	assessment at two locations on	Week 3 (T1=4) (T2=2)		Compliant
		the working pad, at depths of	Week 4 (T1=3) (T2=3)		
		0.6-0.7m			
e	Compaction	Dry Density ratio (DDR) - 95%	Monthly Average (DDR Average) =	Placement on B3 &	Below
	Testing*	Fresh ash acceptable - 93%	92%	CH3	target @
		Brine Ash - 95%		LN South	93%
f	Survey of	No slumping or movement	No evidence of stability /		
	Stack Stability		movement		Compliant
	and Landform				Compilant
	Monitoring				
		1		1	•
2a	Weather	Daily monitoring from weather	Monthly Rain: 29.6 mm		Compliant
		station	Evaporation (mm) = 68.6 mm		·
b	Water Use	Fly ash conditioning	Monthly Water Use:		
		Water Cart Use	Total site ML = 39.5		
		Irrigation	Irrigation ML = 24.8		Compliant
			Fresh Ash Cd. ML = 10.2		
			Brine Ash Cd. ML = 1.29		
			Water Cart ML = 5.28		
С	Static Dust	Static Dust Monitors	Monthly Dust Monitors:		
		Insoluble Solids = 4 g m ⁻²	Insoluble solids = 2.03		0 1: 1
		month ⁻¹ trigger level for site			Compliant
		Incombustible Solids = 4 g m ⁻²	Incombustible = 1.58		
		month ⁻¹ trigger level for site			
		Lamberts North = 3.5 g m ⁻² month ⁻¹	Insoluble solids = 0.35		
d	Dust	Sprinklers & Water Carts Usage	Total 630 sprinklers installed @	Irrigation = 4.5mm	
-	Suppression	Target = 5 mm/day	1406 L/day/sprinkler	Evaporation =	
				2.2mm	Compliant
				Total mm/day =	, ,
				2.2mm	
	ı	1	l	1	

Item	Category	Performance Criteria	Performance Result	Comments /	Status
No.				Actions	
3a	Ash Footprint	Determination of catchment	Total Footprint = 70 ha	Survey completed	
	Areas	footprint (Annual Survey)	Fresh Ash = 8.9 ha	Dec 2015.	
			Brine Ash = 8.5 + 3.4 = 11.9 ha		
			Furnace Ash = 2.1 ha		
			Total Ash = 22.9 ha		Compliant
			Temporary capping = 1.9 ha		
			Permanent capping = 19.8 ha		
			Permanent capping No Veg = 4.8 ha		
			Total capping = 26.5 ha		
b	Surface Water	Ash Contaminated Water	Yes	Surface water	
	Management	contained within site boundary		containments	
		Monitoring	Performed monthly	include detention	
		Brine containments	On brine area	in Lamberts North,	
		Clean water off-site <50 mg L ⁻¹	No water off-site. Pumping from	detention in Mt	Compliant
		total suspended solids	CW Pond 1 into Lamberts North	Piper (now closing	
			Ponds.	out SW Pond 3)	
				and detention on	
				brine pads.	
	T	T	T	Γ	T
4a	Groundwater Elevation	Geotechnical – vibrating wire piezometers Stack stability	Stable readings		
	Lievation	Borehole piezometers	D1 reduced to 2.05 stable and		
		Borenoie piezometers	maintained at this level		
		External locations to ash	maintained at this level		Compliant
		placement area	Stable readings.		Compilant
		Within ash placement area	Vibrating wire piezometers		
		Infiltration to groundwater in	monitoring level at 923.37 m (Dry)		
		brine area	monitoring level at 323.37 m (bry)		

^{*}Compaction percentages are for Dry Density Ratio, Fresh Ash and Brine Ash are targets and not absolutes.

The desktop audits have found that, throughout the reporting period, the contractors have maintained a high level of compliance with the requirements of the OEMP and the effectiveness of management measures.

Based on the Lend Lease Monthly Client reports, information reviewed and site observations made, the operations of Lamberts North have met the OEMP audit requirements for the 2015-16 reporting year.

10.1.2.3 Environment Representative audit

Two internal audits were also performed by the Environmental Representative for the Project, in accordance with EnergyAustralia's internal environmental audit program, and were undertaken throughout the operational phase within the Lamberts North Project area. Auditing was undertaken in accordance with Condition B8 of the Project Approval and the OEMP approved by the DP&E.

The audits were performed in October 2015 and August 2016 and were conducted as a series of interviews on the following dates, with follow up documentation reviews performed as and when required:

• 13th October 2015: Interview with Contract Administrator and Contractor Environment Manager in regards to Air Quality

- 17th August 2016: Interview with Contract Administrator and Contractor Environment Manager in regards to Community Complaints
- 29th August 2016: Interview with EANSW Environment Officer in regards to Community Complaints

The scope of the audits was to assess the standard of compliance with documented requirements / procedure(s) and to make recommendations, where appropriate, to enable improved environmental performance. This internal audit was conducted as part of the internal audit program specified for EMSAP-16 Internal Audit.

Completion of the audit, using the Audit Checklist to record the audit findings following:

- Interviews with EnergyAustralia NSW personnel / contractors / suppliers;
- Examination of data, records, reports and checklists;
- Review of procedures and processes used;
- Field Inspections.

The Environmental Representative found a high level of environmental compliance was observed throughout the Lamberts North Project. This was evidenced not only during environmental reviews undertaken by the Environmental Representative, but also via the environmental management system maintained by the Lend Lease. This was reflected in the fact that there were no significant environmental incidents or issues identified throughout the life of the project. There has also been no public concern or monitoring exceedance identified to date.

Several observations, opportunities for improvement (OIs) and potential non-compliances were identified during the internal audit and are due to be rectified within the next reporting period.

Tables 15 and 16 provide the findings and current status of any corrective actions arising from the October 2015 and August 2016 audits. The detailed Internal Audit reports can be found in Appendices H & I. In addition, an update on the progress of actions taken to resolve the audit findings from the August 2015 Lamberts North Internal Audit (detailed within the 2013-14 AEMR) is provided in Table 17.

Table 15 Findings from the October 2015 Lamberts North Internal Audit (EANSW, 2015c)

Item No.	Cat.	Finding	Action	Responsible Party	Status	Practical Completion Date
1	NC	The AQMMP Section 6.6.6 of the OEMP requires that samples will be removed from the dust deposition gauges on a monthly basis by a NATA approved laboratory and compared to baseline dust deposition monitoring records from Mount Piper, and the DECC amenity based criteria for dust deposition of 3.5 g/m2/month (annual). Monthly analysis is performed by NATA accredited laboratory. The results are updated into Air Quality database; however a baseline criterion is a blanket 4.0g/m2/month (annual) which is not applicable to Lamberts North. Lend Lease also report in their monthly client report to the incorrect baseline for Lamberts North.	It is recommended that the correct baseline criterion of 3.5 g/m2/month is incorporated into the database for monthly comparison to ensure compliance with the AQMMP. It is recommended that Lend Lease and EANSW amend their reporting criteria to the correct baseline.	Environment / Lend Lease	EANSW dust gauge monitoring database still needs to be updated to contain the correct baseline criteria for Lamberts North dust gauges. Lend Lease have amended their monthly client reports to include the correct criteria for Lamberts North.	31 December 2016 30 June 2017

Item No.	Cat.	Finding	Action	Responsible Party	Status	Practical Completion Date
2	NC	Complaints AQMMP Section 6.6.5 OEMP requires that in the event of exceeded dust levels at the sensitive receiver locations, EnergyAustralia NSW shall carry out an investigation of TSP and/or PM to determine whether operations at Lamberts North were the potential cause of this exceedance. Specific criterion for PM and TSP has been provided in Table 6-24 performance indicators. Exceedances are currently investigated in the AEMR.	It is recommended that the Air Quality database incorporate mechanisms to flag exceedances that will pre-empt investigations prior to the AEMR.	Environment	EANSW dust gauge monitoring database still needs to be updated to contain the correct baseline criteria for Lamberts North dust gauges. Lend Lease have amended their monthly client reports to include the correct criteria for Lamberts North.	31 December 2016 30 June 2017
3	OI	Reporting AQMMP Section 6.6.5 OEMP requires that in regard to any air quality/dust management, monitoring and any complaints will be provided in a Monthly Environmental Report. Lend Lease report air quality/ dust management in client monthly compliance meeting and report to EnergyAustralia NSW. No reporting of air quality other than opacity is reported in EA NSW monthly compliance meetings.	It is recommended including reference to air quality in EANSW monthly compliance meetings	Environment	Suggestion made that there should be a graph within the monthly compliance meetings that shows the monthly results from all of the dust gauges and Lamberts North CoAs exceedance criteria to indicate if an exceedance has occurred. This will enable prompt investigation of any exceedances. This suggestion is currently being considered and will be incorporated once the dust gauge monitoring database has been updated.	31 December 2016 30 June 2017

Report Title: Mt Piper Ash Placement Project Lamberts North Annual Environmental Management Report 2015-2016

2015 - 2016

Table 16 Findings from August 2016 Lamberts North Internal Audit (EANSW, 2016b)

Item	Cat.	Finding	Action	Responsible	Status	Practical
No.				Party		Completion Date
1	OI	In the event of an Environmental Incident, there is no requirement for an Environment Personnel to notify and follow direction from, the Director-General (as per conditions E19 and E20)	Create a task in the Environment Standard Job for Environment /Community Complaints to include the notification of a regulatory authority if required and to follow their directions	Environment Officer	New task has been added to Std. Jobs ENVCOM and ENVINC in regards to the notification of a regulatory authority if required.	30 December 2016 COMPLETE
2	OI	The Project Manager /Site Manager's Responsibilities include adherence to community complaint procedures. Contract administrator mentioned in the audit open meeting that there is only a verbal understanding that the Project Manager will notify the Contract Administrator of a complaint.	Review the OEMP and insert the responsibility of the Project Manager to communicate any complaints Lend Lease receives, to the Contract Administrator.	Environment Officer	Project Manager Responsibilities outlined within the OEMP have been updated to include the communication of any complaints Lend Lease receive to the Contract Administrator.	30 December 2016 COMPLETE
3	OI	There isn't a community complaints section within weekly and monthly communication documents between Lendlease and EnergyAustralia NSW. By inserting a complaint section, noting the absence of complaints will acknowledge the possibility and risk of this event.	Insert a community complaints section within communication channels between Lendlease and EA	Contract administrator / Lend Lease	For discussion at Lend Lease contractor meeting.	30 December2016 28 February 2017
4	OI	There are no records (besides emails) regarding the acceptance of Virgin Excavated Natural Material (VENM) waste from offsite.	Signed copies of the VENM certificate to be filed for future reference	Contract administrator / Lend Lease	For discussion at Lend Lease contractor meeting.	30 December2016 28 February 2017
5	OI	Waste tracking at Lamberts North is communicated verbally from truck drivers to the Environmental Representative, who then records it in a book. Comments were that the truck drivers only communicated these events if they remembered.	A waste tracking form should be developed and placed into all trucks. Current method of truck drivers notifying Jane Aitken of movements appears to happen infrequently.	Contract administrator / Lend Lease	For discussion at Lend Lease contractor meeting.	30 December2016 28 February 2017

Report Title: Mt Piper Ash Placement Project Lamberts North Annual Environmental Management Report 2015-2016

Lamberts North Ash Placement Project

2015 - 2016

Item No.	Cat.	Finding	Action	Responsible Party	Status	Practical Completion Date
6	OI	Waste generated by the ash placement activities are identified in the OEMP. However, how these wastes are managed is not specified.	Update OEMP to specify how wastes are managed.	Environment Officer	For discussion at Lend Lease contractor meeting.	30 December2016 28 February 2017
		Identifying how these wastes are managed will assist planning, in improving waste management practises. This should be specified in the OEMP.				

Report Title: Mt Piper Ash Placement Project Lamberts North Annual Environmental Management Report 2015-2016

Table 17 Status update of Findings from August 2015 Lamberts North Internal Audit (EANSW, 2015b)

Item No.	Cat.	Finding	Action	Responsible Party	Status	Practical Completion Date
1	NC	SSWMP Section 6.5.3.4 OEMP requires clean and dirty water sediment ponds form the primary source of water for dust suppression, as well as irrigation. Cooling water currently forms the primary source of water for dust suppression and irrigation.	Recommend using clean and dirty water ponds as primary source for dust suppression and irrigation.	Lend Lease	Irrigation pumps set up on LN Pond 2 after May 4th 2015.	31 January 2016 COMPLETE
2	NC	The SSWMP Section 6.5.4 of the OEMP requires the establishment of an erosion and sediment emergency procedure that can be used during an unlikely major erosion event. Emergency procedures are to maintain the lowest point for capture of water of approx.160mL in an hour. Stability bund is in place (geotechnically designed to not breach). However no emergency procedure is evident for a major erosion event.	Recommend preparing erosion and sediment emergency procedure.	Lend Lease	The emergency procedure has been prepared and is in place. The emergency plan has been incorporated into the Repository Management Plan (since October 2015, see Part 4.5), RMP Version 09, Dated 20/10/2015.	31 January 2016 COMPLETE
3	NC	The SSWMP Section 6.5.4 of the OEMP requires that all staff working on-site made aware of erosion and sediment emergency procedure. Lend Lease employees may be aware of designed structural plan, but no emergency procedure for a major erosion event exists.	Once emergency procedure is in place recommend that all employees of both Lend Lease and EnergyAustralia NSW are made aware of procedure.	Lend Lease / EnergyAustralia NSW	The emergency procedure has been prepared and is in place. The emergency plan has been incorporated into the Repository Management Plan (since October 2015, see Part 4.5), RMP Version 09, Dated 20/10/2015. Emergency response chain of information is also noted within weekly instructions provided to ash placement teams.	31 January 2016 COMPLETE

Report Title: Mt Piper Ash Placement Project Lamberts North Annual Environmental Management Report 2015-2016

2015 - 2016

Item No.	Cat.	Finding	Action	Responsible Party	Status	Practical Completion Date
4	OI	SSWMP Section 6.5.3.4 OEMP requires design of pond sizes on the basis of catchment areas and where possible sized to a target of minimum 50 year ARI event. 10ML may not be adequate to accommodate 50 year ARI.	Recommend investigating adequacy of pond sizes.	Lend Lease	The site repository management plan 2015 (Ver. 09) notes pond sizes (Part 4.1.9.3, Table 4-6), p 43-44). At median rainfall the site needs to have 33 ML of storage. The site is currently operating with 25.2 ML. Next review for catchment is the Repository Management Plan for 2016.	31 January 2016 COMPLETE

11. Incidents and non-compliances during the reporting period

No incidents or non-compliances during the reporting period.

12. Activities Proposed in the reporting period

12.1 Environmental Management Targets and Strategies for the Next Year

Environmental management targets and strategies for the 2016-17 reporting year are as follows:

- Continue all required monitoring.
- Investigate the potential source of elevated trace metal concentrations in bore MPGM4/D20.
- Perform any outstanding actions from the previously performed Lamberts North Environmental Representative audits.
- Maintain the permanent subsurface drainage system along the stability wall.
- Manage the 14 ML LN Pond2 water levels to ensure irrigation supply and rainfall runoff containment.

13. References

- ANZECC. (2000). *Australian Water Quality Guidelines for Fresh and Marine Waters*. Australian and New Zealand Environmental Conservation Council, ACT.
- Aurecon. (2013). Mt Piper Power Station Ash Placement Lamberts North Operational Noise Assessment September. Aurecon Australia Pty Ltd.
- Aurecon. (2014). Lamberts North Environmental Audit Report Operations. Aurecon Australia Pty Ltd, NSW.
- Aurecon. (2015a). Mt Piper Power Station Ash Placement Lambert North Operational Noise Assessment September. Aurecon Australiasia Pty Ltd.
- Aurecon. (2015b). Lamberts North Water Conditioned Fly Ash Placement Water Quality Monitoring Annual Update Report 2014/15. Aurecon Australia Pty Ltd, NSW.
- Aurecon. (2016a). *Mt Piper Power Station Ash Placement Lambert North Operational Noise Assessment March.*Aurecon Australiasia Pty Ltd.
- Aurecon. (2016b). Lamberts North Water Conditioned Fly Ash Placement Water Quality Monitoring Annual Update Report 2015/16. NSW: Aurecon.
- Cardno. (2015). Neubecks Creek Ecological Monitoring Program Spring 2012-Spring 2014. Cardno Pty Ltd, NSW.
- Cardno. (2016). Neubecks Creek Ecological Monitoring Program Spring 2012-Spring 2015. Cardno Pty Ltd, NSW.
- CDM Smith. (2012a). Lambert North Ash Placement Project Construction Environmental Management Plan. CDM Smith Pty Ltd, NSW.
- CDM Smith. (2012b). Lamberts North Ash Placement Project Groundwater Modelling Report. CDM Smith Pty Ltd, NSW
- CDM Smith. (2013). Lamberts North Ash Placement Project Operation Environmental Management Plan. CDM Smith Pty Ltd, NSW.
- Delta Electricity. (2012). Lamberts North Biodiversity Offset Management Plan. Delta Electricity Western, NSW.
- DMC. (2010). Fly Ash: Strategy Development for Aggregates and Other Bulk Use Applications. DMC Advisory Pty Ltd, NSW.
- DPI. (2012). Conditions of Approval for Mt Piper Ash Placement Lamberts North. Department of Planning & Infrastructure, NSW.
- EANSW. (2015a). Mt Piper Ash Project Lamberts North Biodiversity Offset Management Plan. EnergyAustralia NSW Pty Ltd, NSW.
- EANSW. (2015b). August 2015 Internal Environmental Audit Report Lamberts North Project. EnergyAustralia NSW Pty Ltd, NSW.
- EANSW. (2015c). October 2015 Internal Environmental Audit Report Lamberts North Project. EnergyAustralia NSW Pty Ltd, NSW.

- EANSW. (2016a). Mt Piper Ash Management Strategy 2016 Update. EnergyAustralia NSW Pty Ltd, NSW.
- EANSW. (2016b). August 2016 Internal Environmental Audit Report Lamberts North Project. EnergyAustralia NSW Pty Ltd, NSW.
- EANSW. (2016c). *Mt Piper Ash Repository Lamberts North Air Quality Report 2015-16.* EnergyAustralia NSW Pty Ltd, NSW.
- EPA. (2014). *Environmental Guidelines: Assessment, Classification and Management of Liquid and Non-liquid Wastes*. Environment Protection Authority, NSW.
- Lend Lease. (2015a). Mount Piper & Lamberts North Ash, Dust, Brine Repository Management Plan. Lend Lease Industrial Pty. Ltd.
- Lend Lease. (2015b). *E0003 Monthly Contractor Reports September-December 2015.* NSW: Lend Lease Industrial Pty Ltd.
- Lend Lease. (2016). E0003 Monthly Contractor Reports January-August 2016. NSW: Lend Lease Industrial Pty. Ltd.
- NSW RFS. (2016). Bush Fire Bulletion 2015-16. NSW Rural Fire Service.
- OEH. (2016, December 29). 29 December 2016 Media Release Air Quality results overall good but continue to be affected by hazard reduction burning. Retrieved January 10, 2017, from Office of Environment & Heritage: http://www.environment.nsw.gov.au/media/OEHMedia16122901.htm
- SKM. (2010). *Mt Piper Power Station Ash Placement Project Environment Assessment Project 09_0186.* Sinclair Knight Merz Pty Ltd, NSW.
- SKM. (2011). Mt Piper Power Station Ash Placement Project Submissions Report Project 09_0186. Sinclair Knight Merz Pty Ltd, NSW.
- SKM. (2012). *Mt Piper Power Station Ash Placement Project Consistency Report-Project approval 09_0186.* Sinclair Knight Merz Pty Ltd, NSW.

14. Glossary of Terms

AEMR	Annual Environmental Management Report
СЕМР	Construction Environmental Management Plan
CIP	Community Information Plan
СоА	Condition of Approval (also known as MCoA – Minister's CoA)
СРМ	Construction Project Manager
CSM	Construction Site Manager
DE	Delta Electricity
DECC	Department of Environment & Climate Change
DP&E	Department of Planning and Environment
DPI / DP&I	Department of Planning and Infrastructure
EA	EnergyAustralia
EPL	Environment Protection Licence
LN	Lamberts North
mAHD	Metres Australian Height Datum
NEMMCO	National Electricity Market Management Company
NSW RFS	NSW Rural Fire Service
NPWS	Nation Parks and Wildlife Services
OEH	Office of Environment & Heritage
ОЕМР	Operation Environmental Management Plan
ONVMP	Operational Noise and Vibration Management Plan
RL	Relative Level

Lamberts North Ash Placement Project

2015 - 2016

Appendix A Detailed review checklist for Conditions of Approval

Administrative Conditions

Terms of approval

Minister's Condition of Approval A1

The proponent shall carry out the project generally in accordance with the:

- a) Major Project Application 09_0186;
- b) Mt Piper Ash Placement (two volumes) Environmental Assessment, prepared by Sinclair Knight Merz, August 2010;
- c) Mt Piper Ash Placement Submissions Report, prepared by Sinclair Knight Merz, March 2011;
- d) Delta's Letter to the Department Submissions Report response to the Department and Agency Issues, dated 22 June 2011; and
- e) The conditions of this approval.

Compliance Assessment Observations and Comments

Based on the review undertaken, the Lamberts North operations have been carried out in accordance with the above requirements.

Compliance Assessment Finding - Compliant

Minister's Condition of Approval A2

In the event of an inconsistency between:

- a) The conditions of this approval and any document listed from condition A1a) A1d) inclusive the conditions of this approval shall prevail to the extent of the inconsistency; and
- b) Any of the documents listed from the condition A1a) –A1d) inclusive, the most recent document shall prevail to the extent of the inconsistency.

Compliance Assessment Observations and Comments

No inconsistencies were observed between the documents listed above during implementation of the project or during the course of the review of operations in preparing this AEMR.

Compliance Assessment Finding - Compliant

Report Title: Mt Piper Ash Placement Project Lamberts North Annual Environmental Management Report 2015-2016

Minister's Condition of Approval A3

The proponent shall comply with the reasonable requirements of the Director-General arising from the Department's assessment of:

- a) Any reports, plans or correspondence that are submitted in accordance with this approval; and
- b) The implementation of any actions or measures contained in these reports, plans or correspondence.

Compliance Assessment Observations and Comments

No requests from the Director-General of the DP&E have been received during the 2015-16 reporting period.

Compliance Assessment Finding – Compliant

Minister's Condition of Approval A4

The proponent shall meet the requirements of the Director-General in respect of the implementation of any measure necessary to ensure compliance with the conditions of this approval, and general consistency with the documents listed under condition A1 of this approval.

Compliance Assessment Observations and Comments

Based on the review undertaken, the Lamberts North operations have been carried out in accordance with the above requirements.

Compliance Assessment Finding – Compliant

Limits of approval

Minister's Condition of Approval A5

This approval shall lapse five years after the date on which it is granted, unless the works that are the subject of this approval are physically commenced on or before that time.

Compliance Assessment Observations and Comments

The Project Approval for Lamberts North Ash Repository (DPI, 2012) is dated 16 February 2012 with construction works on the Lamberts North Ash Repository project commencing 07 January 2013, following approval of the CEMP by DP&E in December 2012. Ash placement commenced in September 2013, well before the 'deadline' date.

Compliance Assessment Finding - Compliant

Report Title: Mt Piper Ash Placement Project Lamberts North Annual Environmental Management Report 2015-2016

Statutory requirements

Minister's Condition of Approval A6

The Proponent shall ensure that all licences, permits and approvals are updated and/or obtained as required by law and maintained as required with respect to the project. No condition of this approval removes the obligation for the Proponent to obtain, renew or comply with such licences, permits or approvals.

Compliance Assessment Observations and Comments

Based on the Environmental Assessment (SKM, 2010) and OEMP (CDM Smith, 2013), no permits were required during the operational phase of the project. Prior to construction licences for sinking boreholes were obtained from the NSW Office of Water. No Commonwealth permits, licences or approvals have been identified for the project. The project complies with the requirements of EnergyAustralia NSW's EPL 13007 (See Section 1)

Compliance Assessment Finding – Compliant

Staging

Minister's Condition of Approval A7

Where the Proponent intends to construct and operate the project in discrete stage (i.e. Lamberts North and Lamberts South) it may comply with the requirements in conditions B4, B5, D2, D3 and D4 separately for each stage.

Compliance Assessment Observations and Comments

A CEMP (CDM Smith, 2012a) for construction (CoA B4) including the Construction Noise Management Plan (CoA B5) was approved by the DPI 01 December 2012. An OEMP (CDM Smith, 2013) for operation (CoA D2) of Lamberts North including the Operational Noise Management Plan (CoA D3) and Groundwater Management Plan (CoA D4) was approved by the DPI on 13 May 2013. The abovementioned conditions are compliant for the Lamberts North and have not applied to Lamberts South as no construction works have commenced.

Compliance Assessment Finding - Compliant

Report Title: Mt Piper Ash Placement Project Lamberts North Annual Environmental Management Report 2015-2016

Prior to Construction Conditions

Environmental Representative

Minister's Condition of Approval B1

Prior to the commencement of any construction activities, or as otherwise agreed by the Director-General, the Proponent shall nominate for the approval of the Director-General a suitably qualified and experienced Environmental Representative(s). The Proponent shall engage the Environmental Representative(s) during any construction activities, and throughout the life of the project, or as otherwise agreed by the Director-General. The Environmental Representative(s) shall:

- (a) oversee the implementation of all environmental management plans and monitoring programs required under this approval, and advise the Proponent upon the achievement of these plans/programs;
- (b) consider and advise the Proponent on its compliance obligations against all matters specified in the conditions of this approval and the Statement of Commitments; and
- (c) have the authority and independence to recommend to the Proponent reasonable steps to be taken to avoid or minimise unintended or adverse environmental impacts and, failing the effectiveness of such steps, to recommend to the Proponent that relevant activities are to be ceased as soon as reasonably practicable if there is a significant risk that an adverse impact on the environment will be likely to occur.

Compliance Assessment Observations and Comments

In October 2012 Delta Electricity nominated the Senior Environment Officer Kelly Gillen as the Environmental Representative. The Senior Environment Officer was approved as the Environmental Representative by the DPI on 01 December 2012. The Senior Environment Officer oversees the implementation of Lamberts North operations through attendance at Monthly Client Meetings with Lend Lease. The Senior Environment Officer guides the project through site visits, sampling, auditing and other regulatory activities to ensure compliance with the environmental requirements of the CoAs and all relevant licences.

In April 2015, EnergyAustralia NSW notified the DP&E of Ms Gillen's new position within the organisation and nominated the new Senior Environment Officer Coleen Milroy as the Environmental Representative.

Compliance Assessment Finding – Compliant

Report Title: Mt Piper Ash Placement Project Lamberts North Annual Environmental Management Report 2015-2016

Groundwater Modelling

Minister's Condition of Approval B2

The Proponent shall undertake groundwater modelling by either adapting the existing UTS (2007) groundwater model to Lamberts North or developing a new groundwater model for Lamberts North. The updated model should be calibrated to site-specific data. In either case, the model shall incorporate the findings of groundwater monitoring of the existing ash placement areas. The Proponent shall consult with the SCA in the preparation of the groundwater model and the model shall be provided to the SCA within five months of project approval, unless otherwise agreed by the Director-General.

The model shall address but not necessarily be limited to the following:

- a) The findings of the groundwater monitoring of existing ash placement areas and be based on average groundwater quality data;
- b) Updated predictions of the long term behaviour, fate and impacts of ash placement, in particular for water quality parameters such as sulphates, chloride, boron manganese, nickel, zinc, molybdenum, copper, arsenic and barium;
- c) Updated risk assessment for ground and surface water quality impacts under a range of rainfall events of differing duration and intensities (including up to a 100 year ARI event);
- d) Calibration to site-specific data; and
- e) Identification of appropriate surface and groundwater management measures required in order to achieve a neutral or beneficial effect on water quality.

Prior to construction of Lamberts South, the Lamberts North groundwater model is updated as set out above in items a) – e) in consultation with the SCA, to apply to Lamberts South.

Compliance Assessment Observations and Comments

A Groundwater modelling report was prepared by CDM Smith in November 2012 (CDM Smith, 2012b). The report was prepared in consultation with the SCA and evaluated the potential impacts of construction and operational activities at the site and to assist in determining appropriate surface and groundwater management measures. No construction work has commenced at Lamberts South.

Compliance Assessment Finding - Compliant

Report Title: Mt Piper Ash Placement Project Lamberts North Annual Environmental Management Report 2015-2016

Groundwater Monitoring

Minister's Condition of Approval B3

Baseline groundwater monitoring data, including groundwater quality, location of groundwater monitoring wells, depth and flow of groundwater in the project area should be obtained for a minimum of two sampling events prior to construction and a minimum of two sampling events after construction and prior to ash placement commencing. The baseline monitoring data along with the modelling predications in B2 should be used in the consideration of the design of the ash placement facilities. The location of groundwater monitoring wells and parameters to be monitored should be undertaken in consultation with the SCA.

Prior to construction of Lamberts South the Proponent shall conduct baseline groundwater data collection as set out above, and use the results and the modelling predications in B2 in the consideration of the design of the ash placement facilities.

Compliance Assessment Observations and Comments

Groundwater bores were installed in July 2012 and were licenced with NSW Office of Water. The first sampling event for baseline testing was performed upon installation and prior to construction. The location and parameters to be undertaken were done in consultation with SCA. Existing historical groundwater bores that were established since the construction of Mt Piper are used to supplement the newly installed groundwater bores.

Compliance Assessment Finding – Compliant

Construction Environmental Management Plan

Minister's Condition of Approval B4

The Proponent shall prepare and implement a Construction Environmental Management Plan (CEMP) to outline environmental management practices and procedures to be followed during construction of the project. The Plan shall be prepared in consultation with Lithgow City Council and relevant government agencies, and be consistent with the Guideline for the Preparation of Environmental Management Plants (DIPNR, 2004 or its latest revision) and shall include, but not necessarily be limited to:

- a) A description of all relevant activities to be undertaken on the site during construction including an indication of stages of construction, where relevant;
- b) Identification of the potential for cumulative impacts with other construction activities occurring in the vicinity and how such impacts would be managed;
- c) Details of any site compounds and mitigation, monitoring, management and rehabilitation measures specific to the site compound(s) that would be implemented;
- d) Statutory and other obligations that the Proponent is required to fulfil during construction including all relevant approvals, consultations and agreements required from authorities and other stakeholders, and key legislation and policies;
- e) Evidence of consultation with relevant government agencies required under this condition and how issues raised by the agencies have been addressed in the plan;
- f) A description of the roles and responsibilities for all relevant employees involved in the construction of the project including relevant training and induction provisions for ensuring that all employees, contractors and sub-contractors are aware of their environmental and compliance obligations under these conditions of approval;

Report Title: Mt Piper Ash Placement Project Lamberts North Annual Environmental Management Report 2015-2016

- g) Details of how the environmental performance of construction will be managed and monitored, and what actions will be taken to address identified potential adverse environmental impacts;
- h) Specific consideration of relevant measures to address any requirements identified in the documents referred to under conditions A1b) and A1d);
- i) A complaints handling procedure during construction;
- j) Emergency management measures including measures to control bushfires;
- k) Details of waste management including reuse and/or recycling of waste material, to minimise the need for treatment or disposal of those materials outside the site; and
- I) The additional requirements of this approval.

The CEMP for the project (or any stage of the project_ shall be submitted to the Director-General for approval at least four weeks prior to the commencement of any construction work associated with the project (or stage as relevant), unless otherwise agreed by the Director-General. Construction shall not commence until written approval has been received from the Director-General.

Compliance Assessment Observations and Comments

A CEMP (CDM Smith, 2012a) for construction at Lamberts North was developed in consultation with Delta Electricity Environment Section, NOW and SCA. The CEMP was approved by the DPI in November 2012.

Compliance Assessment Finding – Compliant

Report Title: Mt Piper Ash Placement Project Lamberts North Annual Environmental Management Report 2015-2016

Minister's Condition of Approval B5

As part of the CEMP for the project, the Proponent shall prepare and implement the following plans:

- a) A Construction Noise Management Plan to detail how construction noise impacts would be minimised and managed. The Plan shall be developed in consultation with the EPA and shall include, but not necessarily be limited to:
 - i) Details of how construction activities and an indicative schedule for construction works;
 - ii) Identifications of construction activities that have the potential to generate noise impacts on sensitive receivers;
 - iii) Identification of noise criteria and procedures for assessing noise levels at sensitive receivers;
 - iv) Details of reasonable and feasible actions and measures to be implemented to minimise noise impacts;
 - v) Details of noise monitoring and if any noise exceedence is detected, how any non-compliance would be rectified; and
 - vi) Procedures for notifying sensitive receivers of construction activities that are likely to affect their noise amenity.
- b) A Groundwater Management Plan to detail measures to manage groundwater impacts. The Plan shall be prepared in consultation with the NOW and the SCA and include, but not necessarily be limited to:
 - i) Identification of the construction activities that could affect groundwater at the site, including groundwater interference and impacts to groundwater users and dependent species;
 - ii) A description of the management controls to minimise impacts to groundwater during construction;
 - iii) Methods for monitoring groundwater during construction including a program to monitor groundwater flows and groundwater quality in the project area;
 - iv) A response program to address identified exceedences of existing groundwater quality criteria approved for Area 1 (the existing ash placement area); and
 - v) Provisions for periodic reporting of results to the SCA during construction.
- c) A Soil and Surface Water Management Plan to outline measures that will be employed to manage water on the site, to minimise soil erosion and the discharge of sediments and other pollutants to lands and/or waters throughout the construction period. The Plan shall be based on best environmental practice and shall be prepared in consultation with the SCA and the NOW and any other relevant government agency. The Plan shall include, but not necessarily be limited to:
 - i) Baseline data on the water quality and available flow data in Huons Creek, Lamberts Gully Creek and Neubecks Creek;
 - ii) Water quality objectives and impact assessment criteria for Huons Creek, Lamberts Gully Creek and Neubecks Creek;
 - iii) A geomorphic assessment of the capacity of Lamberts Gully Creek to accommodate additional flow under a range of rainfall events and duration, prior to commencement of construction works;
 - iv) Identification of the construction activities that could cause soil erosion or discharge sediment or water pollutants from the site;
 - v) Description of stockpile locations and disposal methods;

Report Title: Mt Piper Ash Placement Project Lamberts North Annual Environmental Management Report 2015-2016

- vi) A description of the management methods to minimise soil erosion or discharge of sediment or water pollutants from the site, including a strategy to minimise the area of bare surfaces, stabilise disturbed areas, and minimise bank erosion
- vii) Demonstration that the proposed erosion and sediment control measures will conform with, or exceed, the relevant requirements of Managing Urban Stormwater: Soils and Construction (Landcom, 2004)
- viii) A site water management strategy identifying drainage design including the separation of clean and dirty water areas for the project, details of the lining of surface water collection ponds and the associated water management measures including erosion and sediment control and provisions for recycling/reuse of water and the procedures for decommissioning water management structure on the site and consideration to the treatment of water prior to discharge to the environment;
- ix) Measures to monitor and manage soil and water impacts in consultation with NOW and DPI (Fisheries) including: control measures for works close to or involving waterway crossings (including rehabilitation measures following disturbance and monitoring measures and completion criteria to determine rehabilitation success);
- x) Measures to monitor and manage flood impacts in consultation with NOW and shall include, but not necessarily be limited to a flood model for predicted water levels and contingency measures for the site during potential floods;
- xi) A program to monitor surface water quality, including Lamberts Gully Creek and Neubecks Creek;
- xii) A protocol for the investigation of identified exceedences in the impact assessment criteria;
- xiii) A response plan to address potential adverse surface water quality exceedences; and
- xiv) Provisions for periodic reporting of results to DPI (Fisheries), NOW and the SCA as per condition B8.
- d) An Air Quality Management Plan, to provide details of dust control measures to be implemented during the construction of the project. The Plan shall be prepared in consultation with the EPA and should include, but not necessarily be limited to:
 - i) Identification of sources of dust deposition including, truck movements, regrading, backfilling, stockpiles and other exposed surfaces;
 - ii) Identification of criteria, monitoring and mitigation measures for the above sources; and
 - iii) A reactive management programme detailing how and when construction operations are to be modified to minimise the potential for dust emissions, should emissions exceed the relevant criteria.
- e) A Flora and Fauna Management Plan, to outline measures to protect and minimise loss of native vegetation and native fauna habitat as a result of construction of the project. The Plan shall be prepared in consultation with the EPA and shall include, but not necessarily be limited to:
 - i) Plans showing terrestrial vegetation communities; important flora and fauna habitat areas; locations of threatened flora and fauna and areas to be cleared. The plans shall also identify vegetation adjoining the site where this contains important habitat areas and/or threatened species, populations or ecological communities;
 - ii) Procedures to accurately determine the total area, type and condition of vegetation community to be cleared;
 - iii) Methods to manage impacts on flora and fauna species and their habitat which may be directly or indirectly affected by the project, procedures for

vegetation clearing or soil removal/stockpiling and procedures for identifying and re-locating hollows, installing nesting boxes and managing weeds; and

- iv) A procedure to review management methods where they are found to be ineffective.
- f) An Aboriginal Heritage Plan, to monitor and manage Aboriginal heritage impacts in consultation with the EPA. The plan should include, but not necessarily limited to:
 - i) An updated Cultural Heritage Management Plan to cover the protection of sites previously recorded in the 2005 Aboriginal heritage assessment;
 - ii) Procedures for the management of unidentified objects and/or human remains, including ceasing work;
 - iii) Aboriginal cultural heritage induction processes for construction personnel; and
 - iv) Procedures for ongoing Aboriginal consultation and involvement should Aboriginal heritage sites or objects be found during construction.
- g) An Ash Transportation Plan, to provide details on the preferred option for the transportation of ash from Mt Piper Power Station to the ash placement areas.

 The Plan shall include but not necessarily be limited to:
 - i) Justification of the proposed option for ash transportation (either haulage access roads and/or conveyor) for ash transportation;
 - ii) Details of the proposed option, including construction requirements, impacts and mitigation measures;
 - iii) Plans showing the location of the chosen option; and
 - iv) Provision of mitigation measures should the conveyor breakdown.

Compliance Assessment Observations and Comments

The CEMP for construction and all associated sub-plans for Lamberts North (CDM Smith, 2012a) was developed in consultation with Delta Electricity's Environment Section, NOW and SCA. The CEMP was approved by the DPI on 01 December 2012.

Compliance Assessment Finding – Compliant

Report Title: Mt Piper Ash Placement Project Lamberts North Annual Environmental Management Report 2015-2016

Biodiversity Offsets

Minister's Condition of Approval B6

The Proponent shall develop and submit for approval of the Director-General, a Biodiversity Offset Management Plan. The Biodiversity Offset Management Plan is to be submitted within 12 months of the project approval, unless otherwise agreed to by the Director-General. The Plan shall be developed in consultation with the EPA and shall:

- a) Identify the objectives and outcomes to be met by the Biodiversity Offset Management Plan;
- b) Describe the size and quality of the habitat/vegetation communities of the offset;
- c) Identify biodiversity impacts, including impacts related to the loss of impacted flora and fauna including threatened Capertee Stringybark (Eucalyptus cannonii), nine (9) hectares on remnant vegetation (including Red Stringy Bark Woodland, Scribbly Gum Woodland, Ribbon Gum Woodland), habitat for microbat and woodland bird species and the 31 ha of rehabilitated vegetation to be removed;
- d) Describe the decision-making framework used in selecting the priority ranking of compensatory habitat options available in the region. Where possible, this should include purchase of land, development of agreements with identified land management authorities (e.g. EPA, local Council) for long term management and funding of offsets and mitigation measures;
- e) Include an offset for direct and indirect impacts of the proposal which maintains or improves biodiversity values;
- f) Identify the mechanisms for securing the biodiversity values of the offset measures in perpetuity and identify a monitoring regime, responsibilities, timeframes and performance criteria; and
- g) Detail contingency measures to be undertaken should monitoring against performance outcomes. Rehabilitation measures are required to be implemented to ensure that the biodiversity impacts are consistent with a maintain or improve biodiversity outcome.

Compliance Assessment Observations and Comments

A Biodiversity Offset Management Plan (BOMP) for Lamberts North in consultation with OEH was submitted 14 May 2013 to DPI. The BOMP (Delta Electricity, 2012) was not approved 18 June 2013 and DPI requested the BOMP to be revised to include an offset of 1:1 to the existing rehabilitation site and be resubmitted. The BOMP was revised in consultation with OEH and submitted 23 July 2015. The revised BOMP (EANSW, 2015a) was approved 24 August 2015. A Biodiversity Offset Strategic Outline (BOSO) was prepared for Lamberts South and was considered appropriate by the Department.

Compliance Assessment Finding – Compliant

Report Title: Mt Piper Ash Placement Project Lamberts North Annual Environmental Management Report 2015-2016

Ecological Monitoring & Compliance Monitoring & Tracking

Minister's Condition of Approval B7

The Proponent shall prepare and implement an Ecological Monitoring Program prior to construction, in consultation with the NOW and the DPI (Fisheries), to monitor and quantify the impacts on the ecology of Neubecks Creek and the associated riparian environment. The Program shall include, but not necessarily be limited to:

- a) A sampling, data collection and assessment regime to establish baseline ecological health and for ongoing monitoring of ecological health of the in-stream environment during construction and throughout the life of the project (including operation);
- b) At least one in-stream sampling period prior to ash placement at Neubecks Creek and at least two (2) sampling periods following ash placement at each of Lamberts North and Lamberts South;
- c) An assessment regime for monitoring the ecological health of the riparian environment for a period of at least five (5) years after final capping; and
- d) Management measures to address any adverse ecological impacts.

Compliance Assessment Observations and Comments

The Ecological Monitoring Plan (EMP) was produced 31 November 2012 in consultation with NOW and DPI (Fisheries). Baseline data was sampled 7 November 2012 and autumn and spring sampling obtained for 2013 and 2014. Spring sampling for the September 2015 – August 2016 reporting period was performed in December 2015 (Cardno, 2016).

Compliance Assessment Finding - Compliant

Minister's Condition of Approval B8 & B9

- B8 The Proponent shall develop and implement a Compliance Tracking Program for the project, prior to commencing construction, to track compliance with the requirements of this approval and shall include, but not necessarily be limited to:
 - a) Provisions for periodic review of the compliance status of the project against the requirements of this approval and the Statement of Commitments detailed in the document referred to in condition A1c) of this approval;
 - b) Provisions for periodic reporting of the compliance status to the Director-General;
 - c) A program for independent environmental auditing in accordance with AS/NZ ISO 19011:2003 Guidelines for Quality and/or Environmental Management Systems Auditing;
 - d) Procedures for rectifying any non-compliance identified during environmental auditing or review of compliance;
 - e) Mechanisms for recording environmental incidents and actions taken in response to those incidents;
 - f) Provisions for reporting environmental incidents to the Director-General during construction and operation; and
 - g) Provisions for ensuring all employees, contractors and sub-contractors are aware of, and comply with, the conditions of this approval relevant to their respective activities.

The Compliance Tracking Program shall be implemented prior to construction of the project with a copy submitted to the Director-General for approval at least four

Report Title: Mt Piper Ash Placement Project Lamberts North Annual Environmental Management Report 2015-2016

weeks prior to the commencement of the project, unless otherwise agreed by the Director-General.

B9 – Nothing in this approval restricts the Proponent from utilising any existing compliance tracking programs administered by the Proponent to satisfy the requirements of condition B8. In doing so, the Proponent must demonstrate to the Director-General how these systems address the requirements and/or have been amended to comply with the requirements of the condition.

Compliance Assessment Observations and Comments

A Compliance Tracking program was developed & implemented prior to commencing construction. The Compliance and Tracking document was approved by DPI on 13 December 2012.

Compliance Assessment Finding - Compliant

Community Information & Complaints Management

Minister's Condition of Approval B10

Prior to construction of the project, the Proponent shall establish and maintain a website for the provision of electronic information associated with the project. The Proponent shall, subject to confidentiality, publish and maintain up-to-date information on this website or dedicated pages including, but not necessarily limited to:

- a) The documents referred to under condition A1 of this approval;
- b) This project approval, Environment Protection Licence and any other relevant environmental approval, licence or permit required and obtained in relation to the project;
- c) All strategies, plans and programs required under this project approval, or details of where this information can be viewed;
- d) Information on construction and operational progress; and
- e) The outcomes of compliance tracking in accordance with the requirements of this project approval.

Compliance Assessment Observations and Comments

A project website is available for the Lamberts North Project:

http://www.energyaustralia.com.au/about-us/what-we-do/projects/mt-piper-and-wallerawang

A link to the DP&E website, which hosts the Environmental Assessment, Submissions report and approvals is available.

Progress on operations and outcomes of compliance tracking are detailed within the Quarterly Community meeting and the minutes from this meeting are available from the following website:

http://www.energyaustralia.com.au/about-us/what-we-do/generation-assets/wallerawang-mtpiper-power-station/community-meeting-minutes

Compliance Assessment Finding – Compliant

Report Title: Mt Piper Ash Placement Project Lamberts North Annual Environmental Management Report 2015-2016

Minister's Condition of Approval B11

Prior to the construction of the project, the Proponent shall ensure that the following are available for community complaints and enquiries during construction and operation:

- a) A 24 hour contact number(s) on which complaints and enquiries about construction and operational activities may be registered;
- b) A postal address to which written complaints and enquiries may be sent; and
- c) An email address to which electronic complaints and enquiries may be transmitted.

The telephone number, postal address and email address shall be published in a newspaper circulating in the local area prior to the commencement of the project. The above details shall also be provided on the website required by condition B11 of this approval.

Compliance Assessment Observations and Comments

A link to the following website is available from the Lamberts North Project Page:

http://www.energyaustralia.com.au/about-us/what-we-do/generation-assets/wallerawang-mtpiper-power-station

This website lists the following contact details for the project:

24 hour contact number – call Mt Piper Power Station on (02) 6354 8111

Postal Address:

EnergyAustralia NSW - Mt Piper Power Station

Locked Bag 1000

Portland NSW 2847

Email: contactus@energyaustraliansw.com.au

Compliance Assessment Finding – Compliant

Minister's Condition of Approval B12

The Proponent shall record the details of complaints received through the means listed under condition B11of this approval in a Complaints Register. The Register shall record, but not necessarily be limited to:

- a) The date and time of the complaint;
- b) The means by which the complaint was made (e.g. telephone, email, mail, in person);
- c) Any personal details of the complainant that were provided, or if no details were provided a note to that effect;
- d) The nature of the complaint;
- e) The time taken to respond to the complaint;
- f) Any investigations and actions taken by the Proponent in relation to the complaint;

Report Title: Mt Piper Ash Placement Project Lamberts North Annual Environmental Management Report 2015-2016

- q) Any follow-up contact with, and feedback from, the complainant; and
- h) If no action was taken by the Proponent in relation to the complaint, the reason(s) why no action was taken.

The Complaints Register shall be made available for inspection by the Director-General upon request.

Compliance Assessment Observations and Comments

Any complaints to EnergyAustralia NSW go via the switchboard, or through email or mail and are then redirected to the appropriate area of EnergyAustralia NSW operations.

All complaints are recorded in the Ellipse system in the Incidents and Complaints Register with all details captured including actions to be taken if necessary as per Environment Management System Administration Procedure for non-conformity, corrective and preventative action. If actions were necessary, a review of those actions is undertaken before the work order is closed. In addition, the ash contractors produce a monthly compliance report including a record of any complaints received.

No complaints have been received regarding the Lamberts North Project for the reporting period.

Compliance Assessment Finding - Compliant

Minister's Condition of Approval B13

Prior to the commencement of construction of the project, the Proponent shall prepare and implement a Community Information Plan which sets out the community communications and consultation processes to be undertaken during construction and operation of the project. The Plan shall include but not be limited to:

- a) Measures for disseminating information on the development status of the project and methods for actively engaging with surrounding landowners, including Forests NSW and affected stakeholders regarding issues that would be of interest/concern to them during construction and operation of the project; and
- b) Procedures to inform the community where work has been approved to be undertaken outside the normal construction hours, in particular noisy activities.

A copy of the plan shall be provided to the Director-General one month prior to the commencement of construction.

Compliance Assessment Observations and Comments

The Lamberts North Ash Placement Stakeholder Communications Plan (September 2012) was specifically prepared and implemented for the purposes of this project. The CIP was published in the local newspaper Lithgow Mercury 08 December 2012. A Community Information Plan (CIP) was also prepared in October 2013. The CIP was recently updated to reflect EnergyAustralia (EA) as the owners and remove any references to Delta Electricity in accordance with a recommendation from the Independent Environmental Audit (Aurecon, 2014).

Compliance Assessment Finding - Compliant

Report Title: Mt Piper Ash Placement Project Lamberts North Annual Environmental Management Report 2015-2016

Design

Minister's Condition of Approval B14

The ash placement areas shall be designed by a suitable qualified expert to ensure structural stability of the ash placement areas.

Compliance Assessment Observations and Comments

Design approved by DP&E 01 December 2012. The ash placement areas were designed by JK Williams, in consultation with Principal Contractors Lend Lease, to ensure structural stability of the ash placement areas. The ash placement areas were constructed in line with the design.

Compliance Assessment Finding - Compliant

During construction conditions

Environmental Incident reporting

Minister's Condition of Approval C1

The Proponent shall notify the Director-General of any environmental incident within 12 hours of becoming aware of the incident. The proponent shall provide full written details of the incident to the Director-General within seven days of the date on which the incident occurred.

Compliance Assessment Observations and Comments

No environmental incidents requiring notification of the Director-General occurred within the September 2015-August 2016 reporting period.

Compliance Assessment Finding – Compliant

Minister's Condition of Approval C2

The Proponent shall meet the requirements of the Director-General to address the cause or impact of any environmental incident, as it relates to this approval, reported in accordance with condition C1 of this approval, within such period as the Director-General may require.

Compliance Assessment Observations and Comments

Not applicable as no incidents requiring notification of the Director-General occurred within the September 2015-August 2016 reporting period.

Compliance Assessment Finding - Not applicable

Report Title: Mt Piper Ash Placement Project Lamberts North Annual Environmental Management Report 2015-2016

Construction Hours

Minister's Condition of Approval C3

Construction activities associated with the project shall only be undertaken during the following hours:

- a) 7:00 am to 6:00 pm, Monday to Fridays, inclusive;
- b) 8:00 am to 1:00 pm on Saturday; and
- c) At no time on Sundays or public holidays.

Compliance Assessment Observations and Comments

A CEMP was prepared for the works associated with the development of Lamberts North in preparation for ash placement and included a Construction Noise Management Plan and Noise Monitoring Program which addressed the construction hours. This was submitted and approved by the DP&I in November 2012.

No construction activities have occurred during the reporting period.

Compliance Assessment Finding – Not applicable

Minister's Condition of Approval C4

Construction outside the hours stipulated in condition C3 of this approval is permitted in the following circumstance:

- a) Where construction works do not cause audible noise at any sensitive receiver; or
- b) For the delivery of materials required outside these hours by the Police or other authorities for safety reasons; or

Where it is required in an emergency to avoid the loss of lives, property and/or to prevent environmental harm.

Compliance Assessment Observations and Comments

No construction activities have been performed during the reporting period.

Compliance Assessment Finding – Not applicable

Minister's Condition of Approval C5

- a) The hours of construction activities specified under condition C3 of this approval may be varied with the prior written approval of the Director-General. Any request to alter the hours of construction specified under condition C3 shall be:
- b) A) considered on a case-by-case basis;
- c) Accompanied by details of the nature and need for activities to be conducted during the varied construction hours; and
- d) Accompanied by information necessary for the Director-General to reasonably determine that activities undertaken during the varied construction hours will not adversely impact on the acoustic amenity of sensitive receiver in the vicinity of the site.

Report Title: Mt Piper Ash Placement Project Lamberts North Annual Environmental Management Report 2015-2016

Compliance Assessment Observations and Comments

Approval was not required for a variation to construction hours.

Compliance Assessment Finding - Not applicable

Construction Noise

Minister's Condition of Approval C6

The construction noise objective for the project is to manage noise from construction activities (as measured by L_{Aea (15 minute)} descriptor) so as not to exceed:

Location	Day (L _{Aeq (15minute)}) dB(A)
All private receivers within the township of Blackmans Flat	46
All other residences	43

The Proponent shall implement reasonable and feasible noise mitigation measures with the aim of achieving the construction noise objective consistent with the requirements of the Interim Construction Noise Guideline (DECC, July 2009), including noise generated by heavy vehicle haulage and other construction traffic associated with the project. Any activities that have the potential for noise emissions that exceed the objective must be identified and managed in accordance with the Construction Noise Management Plan (as referred to under Condition B5a of this approval).

Compliance Assessment Observations and Comments

Construction noise mitigation is detailed in CEMP Noise sub-plan approved by DPI 01 December 2012.

No construction activities have been performed during the reporting period.

Compliance Assessment Finding – Not applicable

Report Title: Mt Piper Ash Placement Project Lamberts North Annual Environmental Management Report 2015-2016

Dust Generation

Minister's Condition of Approval C7

The Proponent shall construct the project in a manner that minimises dust emissions from the site, including wind-blown from earth works and stockpiles and traffic-generated dust. All activities on the site shall be undertaken with the objective of preventing visible emissions of dust from the site. Should visible dust emissions occur at any time, the Proponent shall identify and implement all practicable dust mitigation measures, including cessation of relevant works, as appropriate, such that emissions of visible dust cease.

Compliance Assessment Observations and Comments

Dust generation mitigation is detailed in CEMP Air quality sub-plan approved by DPI 01 December 2012.

No construction activities have been performed during the reporting period.

Compliance Assessment Finding – Not applicable

Heritage Impacts

Minister's Condition of Approval C8

If during the course of construction the Proponent becomes aware of any previously unidentified Aboriginal object(s), all work likely to affect the object(s) shall cease immediately and the EPA (OEH) informed in accordance with the National parks and Wildlife Act 1974. In addition, registered Aboriginal stakeholders shall be informed of the finds. Works shall not recommence until an appropriate strategy for managing the objects has been determined in consultation with the EPA (OEH) and the registered Aboriginal stakeholders and written authorisation from the EPA (OEH) is received by the Proponent.

Compliance Assessment Observations and Comments

The course of action for Aboriginal objects identified during construction is detailed in CEMP Aboriginal sub-plan approved by DPI 01 December 2012. No Aboriginal artefacts were discovered during construction.

Compliance Assessment Finding – Compliant

Minister's Condition of Approval C9

If during the course of construction the Proponent becomes aware of any unexpected historical relic(s), all work likely to affect the relic(s) shall cease immediately and the EPA (OEH (Heritage Branch)) notified in accordance with the Heritage Act 1977. Works shall not recommence until the Proponent receives written authorisation from the EPA (OEH (Heritage Branch)).

Compliance Assessment Observations and Comments

No historic relics were discovered during construction.

Compliance Assessment Finding – Compliant

Report Title: Mt Piper Ash Placement Project Lamberts North Annual Environmental Management Report 2015-2016

Soil and Water Quality Impacts

Minister's Condition of Approval C10

The Proponent shall comply with section 120 of the Protection of the Environment Operations Act 1997 which prohibits the pollution of waters.

Compliance Assessment Observations and Comments

Compliance is achieved through the CEMP Soil and water sub-plan approved by DPI 01 December 2012 and EPL 13007.

Compliance Assessment Finding – Compliant

Minister's Condition of Approval C11

Soil and water management controls shall be employed to minimise soil erosion and the discharge of sediment and other pollutants to lands and/or waters during construction activities, in accordance with:

- a) Managing Urban Stormwater: Soils and Conservation (Landcom, 2004);
- b) Managing Stormwater: Urban Soils and Construction 2A Installation of Services (DECC 2008); and
- c) Managing Stormwater: Urban Soils and Construction Vol. 2C Unsealed Roads (DECC 2008).

Compliance Assessment Observations and Comments

Soil and water controls are detailed in CEMP Soil and Water sub-plan approved by DPI 01 December 2012.

Compliance Assessment Finding – Compliant

Minister's Condition of Approval C12

During construction, the Proponent shall maintain of buffer of 50 metres from the construction work to Neubecks Creek.

Compliance Assessment Observations and Comments

Buffer was maintained as documented in JKW contractor meeting minutes.

Compliance Assessment Finding – Compliant

Report Title: Mt Piper Ash Placement Project Lamberts North Annual Environmental Management Report 2015-2016

Minister's Condition of Approval C13

Surface water drainage must be appropriately engineered and stabilised to convey run off without collapse or erosion. Surface water runoff collection ponds are to be lined.

Compliance Assessment Observations and Comments

Surface water drainage engineered and stabilised as per CEMP Soil and Water sub-plan approved by DPI 01 December 2012.

Compliance Assessment Finding – Compliant

Waste Generation and Management

Minister's Condition of Approval C14

All waste materials removed from the site shall only be directed to a waste management facility lawfully permitted to accept the materials.

Compliance Assessment Observations and Comments

EnergyAustralia NSW manages all site waste in accordance with EPL 13007 disposal and restricted waste area or via waste contractors with licenced waste contractor.

Compliance Assessment Finding – Compliant

Minister's Condition of Approval C15

The Proponent shall not cause, permit or allow any waste generated outside the site to be received at the site for storage, treatment, processing, reprocessing, or disposal on the site, except as expressly permitted by a licence under the Protection of the Environment Operations Act 1997, if such a licence is required in relation to that waste.

Compliance Assessment Observations and Comments

No wastes generated outside the Lamberts North site were allowed to enter the area.

To prevent the unlawful access to the repository area, regular security patrols are conducted across the site. Both Lend Lease and EnergyAustralia NSW personnel are required to report if they encounter any rubbish or wastes outside those that are allowed during routine operations.

Compliance Assessment Finding – Compliant

Report Title: Mt Piper Ash Placement Project Lamberts North Annual Environmental Management Report 2015-2016

2015 - 2016

Minister's Condition of Approval C16

The Proponent shall ensure that all liquid and/or non-liquid waste generated and/or stored on the site is assessed and classified in accordance with the Waste Classification Guidelines (DECC, 2008), or any future quideline that may supersede that document.

Compliance Assessment Observations and Comments

EANSW manages all site waste in accordance with EPL 13007 disposal and restricted waste area or via waste contractors with licenced waste contractor.

Compliance Assessment Finding – Compliant

Prior to Operations conditions

Ash Management

Minister's Condition of Approval D1

The Proponent shall prepare a long-term ash management strategy including a program for investigation and assessment of alternative ash management measures with a goal of 40% reuse of ash by 31 December 2020. The report shall be submitted to the Director-General six months prior to the commencement of operations. The Proponent shall report on the status and outcomes of its investigations to the Director-General every two years from the commencement of the operation of the project, unless otherwise agreed by the Director-General.

Compliance Assessment Observations and Comments

Lamberts North Consistency Report (SKM, 2012) and Ash Management Strategy (DMC, 2010) approved by DPI 30 July 2012 detailing the long-term ash management strategy for ash re-use.

Compliance Assessment Finding - Compliant

Operational Environmental Management Plan

Minister's Condition of Approval D2

The Proponent shall prepare and implement an Operational Environmental Management Plan (OEMP) to detail an environmental management framework, practices and procedures to be followed during operation of the project. The Plan shall be prepared in consultation with Lithgow City Council and relevant government agencies, and shall be consistent with the Guideline for the Preparation of Environmental Management Plans (DIPNR 2004) and shall include, but not necessarily be limited to:

a) Identification of all statutory and other obligations that the Proponent is required to fulfil in relation to operation of the project, including all approvals, licences, approvals and consultations;

Report Title: Mt Piper Ash Placement Project Lamberts North Annual Environmental Management Report 2015-2016

- b) A description of the roles and responsibilities for all relevant employees (including contractors) involved in the operation of the project;
- Overall environmental policies and principles to be applied to the operation of the project;
- d) Standards and performance measures to be applied to the project, and a means by which environmental performance can be periodically reviewed and improved, where appropriate;
- e) Management policies to ensure that environmental performance goals are met and to comply with the conditions of this approval;
- f) The environmental monitoring requirements outlined under condition E12 to E18 inclusive;
- g) Details of waste management including reuse and/or recycling of waste material, to minimise the need for treatment or disposal of those materials outside the site;
- h) Specific consideration of relevant measures to address any requirements identified in the documents referred to under conditions A1b and A1d of this approval; and
- i) The additional requirements of this approval.

The Plan shall be submitted for the approval of the Director-General no later than four weeks prior to the commencement of operation of the project, unless otherwise agreed by the Director-General. Operation shall not commence until written approval has been received from the Director-General.

Nothing in this approval precludes the Proponent from incorporating the requirements of the Operational Environmental Management Plan into existing environmental management systems and plans administered by the Proponent.

Compliance Assessment Observations and Comments

The Operation Environmental Management Plan (CDM Smith, 2013) was approved by DPI in May 2013 and operations at Lamberts North commenced in September 2013.

Compliance Assessment Finding – Compliant

Minister's Condition of Approval D3

As part of the OEMP for the project, required under condition D2 of this approval, the Proponent shall prepare and implement the following Management Plans:

- a) An Operational Noise Management Plan to detail measures to mitigate and manage noise during operations of the project. The Plan shall be prepared in consultation with the EPA and include, but not necessarily be limited to:
 - i) Identification of activities that will be carried out in relation to the project and the associated noise sources;
 - ii) Identification of all relevant sensitive receivers and the applicable criteria at those receivers commensurate with the noise limit specified under condition E7 of this approval;
 - iii) Noise monitoring procedures (as referred to in condition E12 of this approval) for periodic assessment of noise impacts at the relevant receivers against the noise limits specified under this approval and the predicted noise levels as detailed in the EA;
 - iv) Details of all management methods and procedures that will be implemented to control individual and overall noise emissions from the site during operation, including the feasibility of noise reducing benching;

Report Title: Mt Piper Ash Placement Project Lamberts North Annual Environmental Management Report 2015-2016

- v) Procedures to ensure that all reasonable and feasible noise mitigation measures are applied during operation of the project and procedures and corrective actions to be undertaken if non-compliance against the operational noise criteria as detailed in condition E7 is detected at the sensitive receivers; and
- vi) Provisions for periodic reporting of results to the EPA as per condition B8.
- b) A Groundwater Management Plan to detail measures to mitigate and manage groundwater impacts. The Plan shall be prepared in consultation with the NOW and the SCA and include, but not necessarily be limited to:
 - i) Consideration of the revised updated groundwater model as per condition B2;
 - ii) Baseline data on groundwater quality (including Huons Creek), location of groundwater monitoring wells, depth and available flow of groundwater in the project area;
 - iii) Identification of potential sources of water pollutants and management measures;
 - iv) Groundwater assessment criteria including trigger levels for remedial measures;
 - v) A contingency plan for events that have the potential to pollute or contaminate groundwater sources of water. The plan shall include remediation actions and communication strategies (including notification of potentially affected nearby bore users) for the effective management of such an event to prevent discharge of these pollutants from all sources within the project area;
 - vi) A monitoring program as per condition E15 for groundwater connectivity, water levels, groundwater flow and water quality over the short and long term that includes upstream and downstream locations. The program shall continue for a minimum of five years following final capping and landscaping;
 - vii) A protocol for the investigation of identified exceedences of the groundwater impact assessment criteria; and
 - viii) Provisions for periodic reporting of results to the SCA as per condition B8.
- c) A Soil and Surface Water Management Plan to outline measures that will be employed to manage water on the site, to minimise soil erosion and the discharge of sediments and other pollutants to lands and/or waters throughout the life of the project. The Plan shall be based on best environmental practice and shall be prepared in consultation with the NOW and the SCA and DPI (Fisheries). The Plan shall include, but not necessarily be limited to:
 - i) Baseline data on the surface water quality and available flow in Neubecks Creek and Lamberts Gully Creek;
 - ii) Water quality objectives and impact assessment criteria for Neubecks Creek and Lamberts Gully Creek;
 - iii) Identification of the operation activities that could cause soil erosion or discharge sediment or water pollutants from the site;
 - iv) A description of the management controls to minimise soil erosion or discharge of sediment or water pollutant from the site, including a strategy to minimise the area of bare surfaces, stabilise disturbed areas and minimise bank erosion;
 - v) Demonstration that the proposed erosion and sediment control measured will conform with, or exceed, the relevant requirements of Managing Urban Stormwater: Soils and Construction (Landcom, 2004);
 - vi) Details of the water management system including separation of clean and contaminated/polluted water flows, provision for the treatment,

Report Title: Mt Piper Ash Placement Project Lamberts North Annual Environmental Management Report 2015-2016

recycling/reuse and/or discharge of flows;

- vii) Site water balance including water usage for ash placement, sources of water and quantity of run-off generated;
- viii) Details of the lining for the surface water collection ponds;
- ix) Measures to minimise potential surface water infiltration;
- x) A flow and water quality monitoring program for Neubecks Creek and Lamberts Gully Creek that includes discharge points, upstream and downstream locations as per condition E16 and limits for identified pollutants;
- xi) Specified remedial actions and contingency plans to mitigate any water quality exceedences on receiving waters including identified trigger levels for remedial measures or the activation of contingency plans; and
- xii) Provisions for periodic reporting to the DPI (Fisheries) and the SCA as per condition B8.
- d) An Air Quality Management Plan to outline measures to minimise impacts from the project on local air quality. The Plan shall be prepared in consultation with NSW Health and the EPA and include, but not necessarily be limited to:
 - i) Baseline data on dust deposition levels;
 - ii) Air quality objectives and impact assessment criteria;
 - iii) An assessment of alternative methods of ash placement to minimise the exposure of active placement areas to prevailing winds;
 - iv) Mitigation measures to be incorporated during ash placement activities, haulage, etc.;
 - v) An operating protocol for the ash placement irrigation system including activation rates, application rates and area of coverage and means of dealing with water shortages;
 - vi) Detail how ash placement moisture levels will be maintained;
 - vii) A contingency plan to deal with high winds and dust suppression;
 - viii) A protocol for the investigation of visible emissions from the ash placement area;
 - ix) A response plan to address exceedences in visible emissions including PM $_{10}$, TSP and deposited dust from the ash placement areas; and
 - x) An air quality monitoring program as referred to in condition E18 of this approval including identified air quality monitoring locations (including monitoring at sensitive receivers) and meteorological monitoring to predict high wind speed events;
 - xi) Provisions for periodic reporting of results to the EPA as per condition B8; and
 - xii) A protocol for suppressing dust emissions within licence limits under normal and adverse weather conditions at all stages of the ash placement process.
- e) A Landscape/Revegetation Plan to outline measure to minimise the visual impacts of the ash placement areas and ensure the long-term stabilisation of the site and compatibility with the surrounding landscape and land use. The Plan shall include, but not necessarily be limited to:
 - i) Identification of design objectives and standards based on local environmental values, vistas, and land uses;
 - ii) Identification of the timing and progressive implementation of revegetation works for ash placement areas as they are completed, including short-term

Report Title: Mt Piper Ash Placement Project Lamberts North Annual Environmental Management Report 2015-2016

and long term goals including landscape plans;

- iii) A schedule of species to be used in revegetation, including the use of local native species in revegetation works selected by a qualified expert to ensure the rehabilitation works do not compromise the long term integrity of the capping; and
- iv) Procedures and methods to monitor and maintain revegetated areas during the establishment phase and long-term.
- f) A Site Rehabilitation Management Plan to outline measures to stabilise and rehabilitate the site following project completion. The Plan shall be prepared in consultation with the SCA. The Plan shall include, but not necessarily be limited to:
 - i) Reinstatement of geomorphologic stable drainage lines on the rehabilitated areas and a timeframe for rehabilitation;
 - ii) Restoration, rehabilitation and revegetation of the project's site;
 - iii) Measures to control water pollutants from rehabilitated areas; and
 - iv) A program and timeframe for monitoring rehabilitated areas.

Compliance Assessment Observations and Comments

The Operation Environmental Management Plan was prepared by CDM Smith. Sections 6.3 – 6.7 detail the required management plans as outlined above. Approval of the OEMP was granted in May 2013 and operations at Lamberts North commenced in September 2013.

Compliance Assessment Finding – Compliant

Report Title: Mt Piper Ash Placement Project Lamberts North Annual Environmental Management Report 2015-2016

2015 - 2016

Groundwater Quality and Geotechnical Impacts

Minister's Condition of Approval D4

Prior to commencement of operation, the Proponent shall submit a geotechnical report prepared by a suitably qualified expert that demonstrates the site has been engineered as being suitable for ash placement. The report must also provide an evaluation of groundwater levels once re-profiling has been completed.

Compliance Assessment Observations and Comments

An evaluation of groundwater levels at Lamberts North (CDM Smith, 2012b) was provided to DPI May 2013. The groundwater level evaluation report demonstrated that the activities associated with preparation and re-profiling of Lamberts North area had minimal impact on groundwater levels on and immediately adjacent to the site.

Compliance Assessment Finding – Compliant

Report Title: Mt Piper Ash Placement Project Lamberts North Annual Environmental Management Report 2015-2016

Operational conditions

Operational Hours

Minister's Condition of Approval E1

Operational activities associated with the project shall only be undertaken from 6:00 am to 8:00 pm, Monday to Friday and 6:00 am to 5:00 pm Saturday and Sunday.

Compliance Assessment Observations and Comments

Lend Lease have advised that no operational activities have taken place outside the hours designated above. Ash haul truck logs support this statement.

Compliance Assessment Finding – Compliant

Minister's Condition of Approval E2

Operations outside the hours stipulated in condition E1 of this approval are only permitted in the following emergency situations:

- a) Where it is required to avoid the loss of lives, property and/or to prevent environmental harm; or
- b) Breakdown of plant and/or equipment at the ash placement areas or the Mt Piper Power Station and the proposed Mt Piper Power Station Extension project with the effect of limiting or preventing ash storage at the power station outside the operating hours defined in condition E1; or
- c) A breakdown of an ash haulage truck(s) or the conveyor preventing haulage during the operating hours stipulated in condition E1 combined with insufficient storage capacity at the Mt Piper Power Station including the proposed Mt Piper Power Station Extension to store ash outside of the project operating hours; or
- d) In the event that the Australian Energy Market Operator (AEMO), or a person authorised by AEMO, directs the Proponent (as a licensee) under the National Electricity Rules to maintain, increase or be available to increase power generation for system security and there is insufficient ash storage capacity at the Mt Piper Power Station to allow for the ash to be stored.

In the event of conditions E2b or E2c arising, the Proponent is to take all reasonable and feasible measures to repair the breakdown in the shortest time possible.

Compliance Assessment Observations and Comments

Lend Lease have advised that no operational activities have taken place outside the hours. No emergencies requiring out of hours operation have occurred within the reporting period.

Compliance Assessment Finding –Not applicable

Report Title: Mt Piper Ash Placement Project Lamberts North Annual Environmental Management Report 2015-2016

Minister's Condition of Approval E3

In the event that an emergency situation as referred to under condition E2b or E2c occurs more than once in any two month period, the Proponent shall prepare and submit to the Director-General for approval a report including, but not limited to:

- a) The dates and a description of the emergency situations;
- b) An assessment of all reasonable and feasible mitigation measures to avoid recurrence of the emergency situations;
- c) Identification of a preferred mitigation measure(s); and
- d) Timing and responsibility for implementation of the mitigation measure(s).

The report is to be submitted to the Director-General within 60 days of the second emergency situation occurring. The Proponent shall implement all reasonable and feasible mitigation measures in accordance with the requirements of the Director-General.

Compliance Assessment Observations and Comments

Lend Lease have advised that no operational activities have taken place outside the hours. No emergencies requiring out of hours operation have occurred within the reporting period.

Compliance Assessment Finding –Not applicable

Minister's Condition of Approval E4

The Proponent shall notify the EPA prior to undertaking any emergency ash haulage or placement operations outside the hours of operation stipulated in condition E1 of this approval and keep a log of such operations.

Compliance Assessment Observations and Comments

Lend Lease have advised that no operational activities have taken place outside the hours. No emergencies requiring out of hours operation have occurred within the reporting period.

Compliance Assessment Finding –Not applicable

Minister's Condition of Approval E5

The Proponent shall notify the Director-General in writing within seven days of undertaking any emergency ash haulage or placement operations outside of the hours of operation stipulated in condition E1 of this approval.

Compliance Assessment Observations and Comments

Lend Lease have advised that no operational activities have taken place outside the hours. No emergencies requiring out of hours operation have occurred within the reporting period.

Compliance Assessment Finding –Not applicable

Report Title: Mt Piper Ash Placement Project Lamberts North Annual Environmental Management Report 2015-2016

Minister's Condition of Approval E6

The Proponent shall notify nearby sensitive receivers (as defined in the Operational Noise Management Plan required under condition D3s of this approval) prior to 8.00 pm where it is known that emergency ash haulage or placement operations will be required outside the hours of operation stipulated in condition E1 of this approval.

Compliance Assessment Observations and Comments

Lend Lease have advised that no operational activities have taken place outside the hours. No emergencies requiring out of hours operation have occurred within the reporting period.

Compliance Assessment Finding –Not applicable

Operational Noise

Minister's Condition of Approval E7

The cumulative operational noise from the ash placement area and ash haulage activity shall not exceed the following $L_{Aea(15 \, minute)}$ dB(A):

Location	Day	Evening	Night
	(7am to 6pm)	(6pm to 10pm)	(10pm to 7am)
All private sensitive receivers within the township of Blackmans Flat	42	38	35
All other sensitive receivers	42	38	35

This noise criteria set out above applies under all meteorological conditions except for any of the following:

- a) Wind speed greater than 3 metres/second at 10 metres above ground level;
- b) Stability category F temperature inversion conditions and wind speed greater than 2 metres/second at 10 metres above ground level; and
- c) Stability category G temperature inversion conditions.

This criteria does not apply where the Proponent and an affected landowner have reached a negotiated agreement in regard to noise, and a copy of the agreement has been forwarded to the Director-General and the EPA.

Compliance Assessment Observations and Comments

Noise criteria is included in Table 6-4 of the approved OEMP. Meteorological conditions to which the above criteria apply are included in Section 6.3.5.3 of the approved OEMP.

Measured noise levels during noise monitoring performed September 2015 and March 2016 are compliant with operational noise criteria (Aurecon, 2015a; 2016a).

Compliance Assessment Finding - Compliant

Report Title: Mt Piper Ash Placement Project Lamberts North Annual Environmental Management Report 2015-2016

Minister's Condition of Approval E8

To determine compliance with the $L_{Aeq(15 minute)}$ noise limits, the noise monitoring equipment must be located at the most affected point:

- a) Within 30 metres of a dwelling façade where any dwelling on the property is situated more than 30 metres from the property boundary that is closest to the premises; or
- b) Approximately on the boundary where any dwelling is situated 30 metres or less from the property boundary that is closest to the premises.

Compliance Assessment Observations and Comments

Addressed in section 6.3.5.4 of the approved OEMP and section 6.2.2 of this AEMR.

Compliance Assessment Finding – Compliant

Minister's Condition of Approval E9

For the purposes of monitoring noise from the premises to determine compliance with the noise limits:

- a) Class 1 or 2 noise monitoring equipment as defined by AS IEC61672.1-2004 and AS IEC61672.2-2004, or other noise monitoring equipment accepted by the EPA in writing, must be used;
- b) The modification factors in Section 4 of the NSW Industrial Noise Policy must be applied, as appropriate, to the noise levels measured by the noise monitoring equipment;
- c) The meteorological data to be used for determining meteorological conditions is the data recorded by the meteorological weather station at the premises; and
- d) Stability category temperature inversion conditions are to be determined by the sigmatheta method referred to in Part E4 of Appendix E to the NSW Industrial Noise Policy.

Compliance Assessment Observations and Comments

Addressed in Section 6.3.5.4 of the approved OEMP.

Compliance Assessment Finding - Compliant

Minister's Condition of Approval E10

The Proponent shall implement measures to ensure noise attenuation of truck. These measures may include, but are not necessarily limited to, installation of residential class mufflers, engine shrouds, body dampening, speed limiting, fitting of rubber stoppers to tail gates, limiting the use of compression braking, and ensuring trucks operate in a one-way system at the ash placement areas where feasible.

Compliance Assessment Observations and Comments

The plant and equipment mitigation measures are included in Table 6-3 of the approved OEMP. No noise complaints have been received for Lamberts North within the reporting period.

Compliance Assessment Finding - Compliant

Report Title: Mt Piper Ash Placement Project Lamberts North Annual Environmental Management Report 2015-2016

Operational Noise Review

Minister's Condition of Approval E11

Within 60 days of the commencement of operation of the project, unless otherwise agreed to by the Director-General, the Proponent shall submit to the Director-General an Operational Noise Review to confirm the operational noise impacts of the project. The Operational Noise Review shall be prepared in consultation with the EPA. The Review shall:

- a) Identify the appropriate operational noise objectives and levels for sensitive receivers;
- b) Describe the methodologies for noise monitoring, including the frequency of measurements and location of monitoring sites;
- c) Document the operational noise levels at sensitive receivers as ascertained by the noise monitoring program;
- d) Assess the noise performance of the project against the noise criteria specified in condition E7 of this approval and the predicted noise levels as detailed in the report referred to under condition A1b) of this approval; and
- e) Provide details of any entries in the Complaints Register relating to noise impacts.

Where monitoring indicates noise levels in excess of the operational noise criteria specified in condition E7 of this approval, the Proponent shall prepare a report as required by condition E13 of this approval

Compliance Assessment Observations and Comments

The *Operation Noise Review Report* was prepared in October 2013 by Aurecon. The report was submitted to the DPI on 9th October 2013 and the EPA 10th October 2013 for review. The report concluded that the noise resulting from Lamberts North operations comply with the criteria specified in condition E7 at the representative residential receivers at Location 1 and Location 2.

No complaints regarding noise from Lamberts North have been recorded during the reporting period.

Compliance Assessment Finding – Compliant

Ongoing Operational Noise Monitoring

Minister's Condition of Approval E12

The Proponent shall prepare and implement an Operational Noise Monitoring Program to assess compliance against the operational noise criteria stipulated in condition E7 of this approval, throughout the life of the project. The noise monitoring program shall be prepared in consultation with the EPA and must include the proposed frequency of monitoring and as a minimum must include monitoring when there are any significant changes in work locations or processes.

The noise monitoring program shall be prepared in accordance with the requirements of the New South Wales Industrial Noise Policy (EPA, 2000) and shall include, but not be limited to:

- a) Monitoring at Lamberts North, Lamberts South and Blackmans Flat during ash placement activities; and
- b) Monitoring of the effectiveness of any noise mitigation measures implemented under condition D3a) of this approval, against the noise criteria specified in

Report Title: Mt Piper Ash Placement Project Lamberts North Annual Environmental Management Report 2015-2016

condition E7 of this approval.

The Proponent shall forward to the EPA and the Director-General a report containing the results of any non-compliance within 14 days of conducting a noise assessment. The monitoring program shall form part of the Operational Noise Management Plan referred to in condition D3a) of this approval.

Compliance Assessment Observations and Comments

The operational noise monitoring program is included in Table 6-5 of the approved OEMP. Six-monthly monitoring was performed – in September 2015 and March 2016. Both reports state that the noise resulting from Lamberts North operations complies with the criteria specified under condition E7 at the representative residential receivers at Location 1 and Location 2 (Aurecon, 2015a; 2016a).

Compliance Assessment Finding – Compliant

Minister's Condition of Approval E13

Where noise monitoring including as required by condition E11 and E12 of this approval identifies any non-compliance with the operational noise criteria specified under condition E7 of this approval, the Proponent shall prepare and submit to the Director-General a report including, but not limited to:

- a) An assessment of all reasonable and feasible physical and other mitigation measures for reducing noise at the source;
- b) Identification of the preferred measure(s) for reducing noise at the source;
- c) Feedback from directly affected property owners and the EPA on the proposed noise mitigation measures; and
- d) Location, type, timing and responsibility for implementation of the noise mitigation measure(s).

The report is to be submitted to the Director-General within 60 days of undertaking the noise monitoring which has identified exceedences of the operational noise criteria specified under condition E7, unless otherwise agreed to by the Director-General. The Proponent shall implement all reasonable and feasible mitigation measures in accordance with the requirements of the Director-General.

Compliance Assessment Observations and Comments

No non-compliances with the operational noise criteria specified under condition E7 has been reported during the reporting period.

Compliance Assessment Finding – Compliant

Minister's Condition of Approval E14

If after the implementation and feasible source controls, as identified in the report required by condition E13, the noise generated by the project continues to exceed the criteria stipulated in condition E7, the Proponent shall implement at the receiver reasonable and feasible noise mitigation measures, such as double glazing, insulation, air conditioning and/or other building acoustic treatments, in consultation with and with the agreement of the affected landowner.

Compliance Assessment Observations and Comments

No non-compliances with the operational noise criteria specified under condition E7 has been reported during the reporting period.

Compliance Assessment Finding – Not applicable

Report Title: Mt Piper Ash Placement Project Lamberts North Annual Environmental Management Report 2015-2016

Groundwater Monitoring

Minister's Condition of Approval E15

The Proponent shall prepare and implement a Groundwater Monitoring Program to monitor the impacts of ash placement activities on local groundwater quality and hydrology. The Program shall be developed in consultation with the SCA, and shall describe the location, frequency, rationale and procedures and protocols for collecting groundwater samples as well as the parameters analysed and methods of analysis. The monitoring program shall be ongoing for the operation of the project and for a minimum of 5 years following project completion and include, but not be limited to:

- a) Monitoring at established bore sites (or replacement bore sites in the event that the existing sites are damaged or lost) as described in the Groundwater Management Plan as per condition D3b); and
- b) A schedule for periodic monitoring of groundwater quality, depth and flow at all monitoring sites, at an initial frequency of no less than once every month for the first 12 months of operation.

The monitoring program shall form part of the Groundwater Management Plan referred to in condition D3b) of this approval.

Compliance Assessment Observations and Comments

The Groundwater Monitoring program is included as part of the Groundwater Management Plan as Section 6.4.3 of the approved OEMP. Monitoring has been carried out on a continual monthly basis including the first 12 months of operations to establish baseline data.

Results of Groundwater monitoring during the reporting period have been addressed in Section 7.1.2 of this AEMR and can be found in Appendix F.

Compliance Assessment Finding – Compliant

Report Title: Mt Piper Ash Placement Project Lamberts North Annual Environmental Management Report 2015-2016

Surface Water Quality Monitoring

Minister's Condition of Approval E16

The Proponent shall prepare and implement a surface water quality monitoring program to monitor the impacts of the ash placement activities on Neubecks Creek and Lamberts Gully. The Program shall be developed in consultation with the DPI (Fisheries) and the SCA, and shall describe the location, frequency, rationale and the procedures and protocols for collecting water samples as well as the parameters analysed and methods of analysis. The program shall include, but not necessarily be limited to:

- a) Monitoring at the existing water quality monitoring sites as described in the document referred to under condition A1b);
- b) Monitoring at surface water discharge points from Lamberts Gully Creek;
- c) Monitoring at surface water discharge points into Neubecks Creek;
- d) Wet weather monitoring with a minimum of two events recorded within the first 12 months operation of the project; and
- e) A schedule for periodic monitoring of surface quality at all sites throughout the life of the project, at an initial frequency of no less than once every month for the first 12 months and must include, but not be limited to, monitoring of dissolved oxygen, turbidity, sulphates, salinity, boron, manganese, iron, chloride, total phosphorous and total nitrogen.

Compliance Assessment Observations and Comments

The Surface water monitoring programme is included in Table 6.21 of the approve OEMP. Monthly monitoring is performed at the Final Holding Pond monitoring station to Neubecks Creek (LDP01), and at NC01 and WX22. Wet weather monitoring was performed in October 2013 and March 2014.

Results of Surface water monitoring during the reporting period have been addressed in Section 7.2.2 of this AEMR and can be found in Appendix F.

Compliance Assessment Finding – Compliant

Report Title: Mt Piper Ash Placement Project Lamberts North Annual Environmental Management Report 2015-2016

Hydrological Monitoring Program

Minister's Condition of Approval E17

A Hydrological Monitoring Program to assess and quantify the impacts and effectiveness of the transformed section of Huons Creek into a sub-surface drainage line in consultation with the DPI (Fisheries). Monitoring is to be undertaken for a period of five (5) years upon completion of the creek transformation. The program must include sampling for identified pollutants before and after the transformation works and include a sampling site downstream of the sub-surface section of Huons Creek. In the first 12 months following completion of the transformation, monitoring is to be undertaken at least every three (3) months upon completion of the creek transformation and after any heavy wet weather event.

The monitoring program shall form part of the Soil and Surface Water Management Plan referred to in condition D3c) of this approval.

Compliance Assessment Observations and Comments

Huons Creek was filled in during construction of the Lamberts North ash placement site commenced. As such, it was not developed as a sub-surface drain as was originally proposed. A Consistency report (SKM, 2012) was submitted to the DPI on 30 July 2012. The report states that groundwater modelling performed during construction demonstrated that the water contained within the creek was largely groundwater as a result of the Huon Void intersecting the groundwater table. Based on this finding, the hydrological monitoring program was incorporated into the Groundwater Management Plan.

Compliance Assessment Finding – Compliant

Air Quality Monitoring

Minister's Condition of Approval E18

The Proponent shall prepare and Air Quality Monitoring Program, in consultation with the EPA and NSW Health. The Program shall include, but not necessarily be limited to, monitoring for dust. Monitoring sites shall be identified as per condition D3d). The air quality monitoring program shall be ongoing for the life of the project, and during final rehabilitation and stabilisation of the site.

The monitoring program shall form part of the Air Quality Management Plan referred to in condition D3d) of this approval.

Compliance Assessment Observations and Comments

The Air Quality Monitoring Program is included in section 6.6.6 of the approved OEMP. It states that air quality monitoring will be undertaken for the life of the project. TEOM and dust gauge data has been collected monthly in the first 12 months of operation to determine whether additional monitoring stations are required as a result of the project. The results of Air Quality monitoring during the reporting period are addressed in Section 1.1.1 of this AEMR and can be found in Appendix G.

Compliance Assessment Finding – Compliant

Report Title: Mt Piper Ash Placement Project Lamberts North Annual Environmental Management Report 2015-2016

Environmental Incident Reporting

Minister's Condition of Approval E19 and E20

- E19 The Proponent shall notify the Director-General of any environmental incident within 12 hours of becoming aware of the incident. The Proponent shall provide full written details of the incident to the Director-General within seven days of the date on which the incident occurred.
- E20 The Proponent shall meet the requirements of the Director-General to address the cause or impact of any environmental incidents, as it relates to this approval, reported in accordance with condition E19 of this approval, within such period as the Director-General may require.

Compliance Assessment Observations and Comments

No environmental incidents requiring notification of the Director-General occurred within the reporting period.

Compliance Assessment Finding – Compliant

Report Title: Mt Piper Ash Placement Project Lamberts North Annual Environmental Management Report 2015-2016

Annual Performance Reporting

Minister's Condition of Approval E21

The Proponent shall, throughout the life of the project, prepare and submit to the Director-General, and Annual Environmental Management Report (AEMR). The AEMR shall review the performance of the project against the Operation Environmental Management Plan (refer to condition D2 of this approval) and the conditions of this approval. The AEMR shall include, but not necessarily be limited to:

- a) Details of compliance with the conditions of this approval;
- b) A copy of the Complaints Register (refer to condition B11 of this approval) for the preceding twelve-month period (exclusive of personal details), and details of how these complaints were addressed and resolved;
- c) Identification of any circumstances in which the environmental impacts and performance of the project during the twelve month period have not been generally consistent with the environmental impacts and performance predicted in the documents listed under condition A1 of this approval, with details of additional mitigation measures applied to the project to address recurrence of these circumstances;
- d) Results of all environmental monitoring required under conditions of this approval, including interpretations and discussion by a suitable qualified person; and
- e) A list of occasion in the twelve month period when environmental goals/objectives/impact assessment criteria for the project have not been achieved, indicating the reason for failure to meet the criteria and the action taken to prevent recurrence of that type of failure.

The Proponent shall submit a copy of the AEMR to the Director-General every year, with the first AEMR to be submitted no later than fourteen months after the commencement of operation of the project unless otherwise agreed by the Director-General. The Director-General may require the Proponent to address certain matters in relation to the environmental performance of the project in response to the Director-General's review of the Annual Environment Management Report. Any action required to be undertaken shall be completed within such period as the Director-General may require. The Proponent shall make copies of each AEMR available for public inspection on request. Copies of the AEMR shall be sent to the EPA and the SCA.

Compliance Assessment Observations and Comments

This AEMR satisfies the requirements of CoA E21.

Compliance Assessment Finding – Compliant

Independent Environmental Auditing

Minister's Condition of Approval E22

Within 12 months of commencement of operation of Lamberts North and Lamberts South and then as may be directed by the Director-General, the Proponent shall commission an independent person or team to undertake and Environmental Audit of the project. The independent person or team shall be approved by the Director-General prior to the commencement of the Audit. The Audit shall:

- a) Be carried out in accordance with ISO 19011:2002 Guidelines for Quality and/or Environmental Management Systems Auditing;
- b) Assess compliance with the requirements of this approval, and other licences and approvals that apply to the project;
- c) Assess the environmental performance of the project against the predictions made and conclusions drawn in the documents referred to under conditionA1 of this approval;
- d) Review the effectiveness of the environmental management of the project, including any environmental impact mitigation works; and
- e) Review the adequacy of the Proponent's response to any complaints made about the project identified in the Complaints Register.

The Environmental Audit Report shall be submitted to the Director-General within two months of the completion of the Audit, detailing the findings and recommendations of the Audit and including a detailed response from the Proponent to any of the recommendations contained in the Report.

Compliance Assessment Observations and Comments

In accordance with the above condition, EnergyAustralia engaged Aurecon to undertake the independent environmental audit on 2nd – 3rd September 2014.

Compliance Assessment Finding – Compliant

Waste Generation and Management

Minister's Condition of Approval E23

All waste materials removed from the site shall only be directed to a waste management facility lawfully permitted to accept the materials.

Compliance Assessment Observations and Comments

Lend Lease utilises EnergyAustralia NSW's waste management facilities for wastes generated in the operation of the repository, including waste oils, general waste and materials for recycling. These are stored in intermediate storage facilities at Mt Piper Power Station and routinely removed by EnergyAustralia NSW's waste contractors. No additional waste materials were generated during the reporting period.

Compliance Assessment Finding - Compliant.

Minister's Condition of Approval E24

The Proponent shall not cause, permit or allow any waste generated outside the site to be received at the site for storage, treatment, processing, reprocessing, or disposal on the site, except as expressly permitted by a licence under the Protection of the Environment Operations Act 1997, if such a licence is required in relation to that waste.

Report Title: Mt Piper Ash Placement Project Lamberts North Annual Environmental Management Report 2015-2016

2015 - 2016

Compliance Assessment Observations and Comments

No wastes generated outside the Lamberts North site are allowed to enter the area.

To prevent the unlawful access to the repository area, regular security patrols are conducted across the site. Both Lend Lease and EnergyAustralia NSW security personnel are required to report if they encounter wastes outside those that are allowed during routine operations.

Compliance Assessment Finding – Compliant

Minister's Condition of Approval E25

The Proponent shall ensure that all liquid and/or non-liquid waste generated and/or stored on the site is assessed and classified in accordance with the Waste Classification Guidelines (DECC, 2008), or any future guideline that may supersede that document.

Compliance Assessment Observations and Comments

Lend Lease provides Monthly Ash Placement Work Instructions to address all issues of routine site maintenance as part of a monthly work program. Waste management is conducted in accordance with EPA guidelines.

Compliance Assessment Finding – Compliant

Report Title: Mt Piper Ash Placement Project Lamberts North Annual Environmental Management Report 2015-2016

Post Operation conditions

Project Completion Management Plan

Minister's Condition of Approval F1

No later than one month prior to the decommissioning of the project, or as otherwise agreed by the Director-General, the Proponent is to prepare a Project Completion Management Plan, in consultation with the SCA, for the approval of the Director-General. The Plan is to include, but not necessarily be limited to:

- a) Identification of structures to be removed and how they will be removed;
- b) Measures to reduce impacts on the environment and surrounding sensitive land uses;
- c) Details of components to be recycled;
- d) Details of rehabilitation and revegetation with reference to the biodiversity offset required under condition B6;
- e) Groundwater assessment criteria including trigger levels for remedial measures;
- f) A groundwater monitoring program as per condition E15 for groundwater connectivity, water levels, groundwater flow and water quality over the short and long term that includes upstream and downstream locations. The program shall continue for a minimum of five years following final capping and landscaping;
- g) A contingency plan to address potential exceedences and mitigation measures in groundwater and groundwater quality impacts and if exceedences continue, implementation of further measures and groundwater monitoring to demonstrate compliance;
- h) Surface water assessment criteria including trigger levels for remedial measures;
- i) Available flow and water quality monitoring program for Neubecks Creek and Lamberts Gully Creek that includes discharge points, upstream and downstream locations as per condition E16 and limits for identified pollutants. The program shall continue for a minimum of five years following final capping and landscaping; and
- j) A contingency plan to address potential exceedences and mitigation measures in surface water and surface water quality impacts and if exceedences continue, implementation of further measures and surface water monitoring to demonstrate compliance.

Compliance Assessment Observations and Comments

Project is still in operational phase.

Compliance Assessment Finding - Not Applicable

Report Title: Mt Piper Ash Placement Project Lamberts North Annual Environmental Management Report 2015-2016

Appendix B

OEMP – Table 4-1: Licences, permits and approvals required for the Project

(refer to CD for Full Appendix)

2015 - 2016

Appendix C Environmental Monitoring Program (refer to CD for Full Appendix)

Appendix D Lamberts North Operational Noise Assessment – September 2015 (Refer to CD for Full Appendix)

Appendix E Lamberts North Operational Noise Assessment – March 2016 (Refer to CD for Full Appendix)

2015 - 2016

Appendix F Lamberts North Ash Repository Water Quality Report 2015 – 2016 (refer to CD for Full Appendix)

Appendix G Mt Piper Ash Repository Lamberts North Air Quality Report 2015 – 2016

(refer to CD for Full Appendix)

2015 - 2016

Appendix H Lamberts North Internal Audit October 2015 (Refer to CD for Full Appendix)

2015 - 2016

Appendix I Lamberts North Internal Audit August 2016 (Refer to CD for Full Appendix)

2015 - 2016

Appendix J Nalco Laboratory QA and QC 2015-2016 (Refer to CD for Full Appendix)